Precedent Images

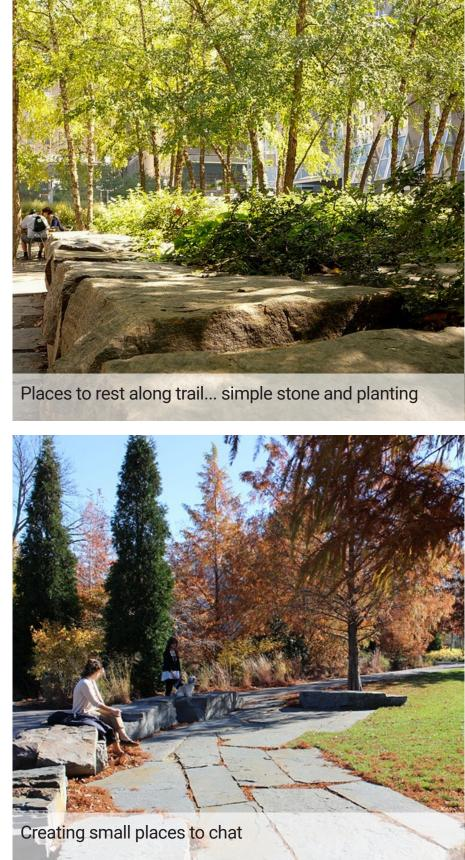
TRAIL AND REST AREAS








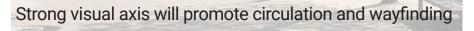
Varied trail pathways promote exploration

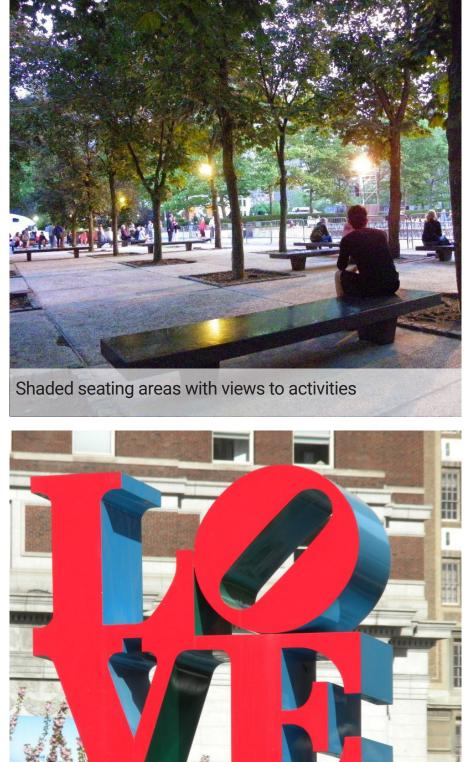




ENTRY AND PROMENADE







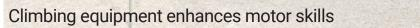
Statement artistic signage, could say "ROC"



Seating within trees and along promenade
















Erie Harbor Enhancements - Phase II Schematic Design Alternatives April 2018

NATURALIZED PLANTING / DISCOVERY PATHS



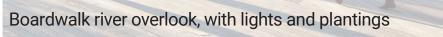




Pockets of native habitat along pathways

WATERFRONT PATHWAYS AND PLAZAS







pportunities for river access, being close to water









Waterfront seating and trails




Waterfront promenade with natural boulders















City Project I.D. #17307 NYSDOS Contract #C1000714 This document was prepared with funding provided by the New York State Department of State under Title 11 of the Environmental Protection Fund.






PLAZAS AND GATHERING AREAS





PLAYFUL RESTING AND CLIMBING









Natural boulders as accent and seating

Picnic areas along pathways

Traditional play equipment can use topography





