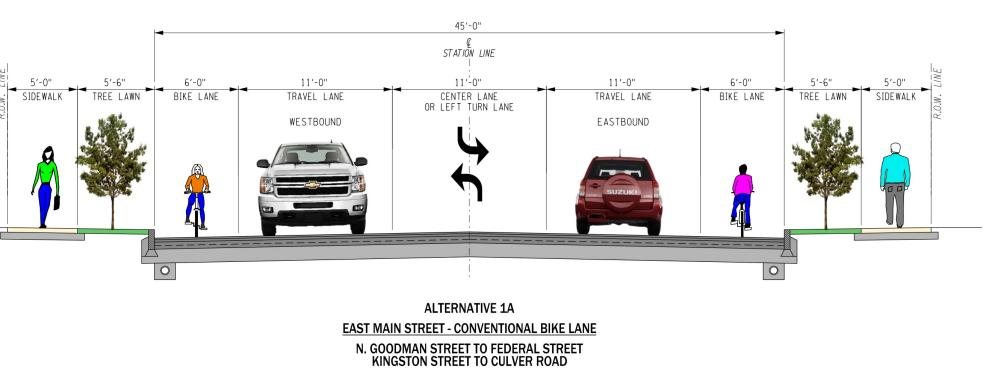
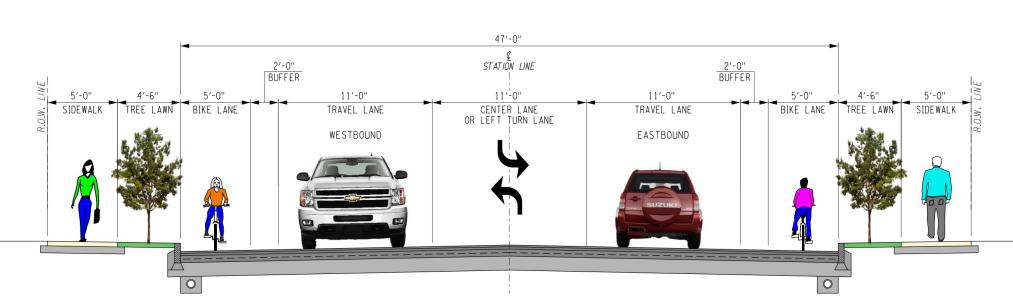
East Main Street Reconstruction Project



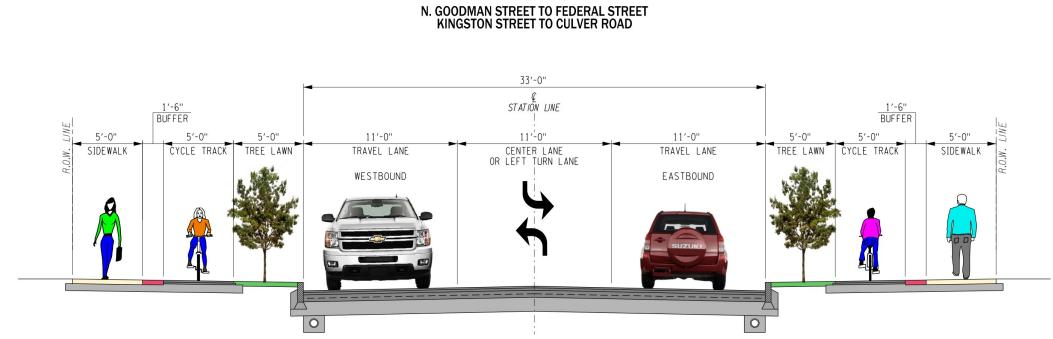


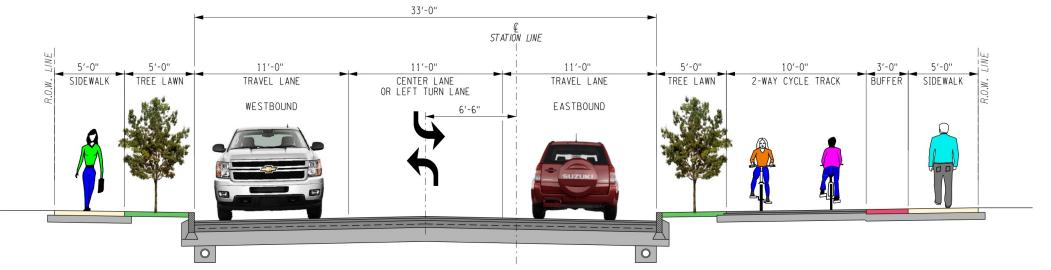


ALTERNATIVE 1B EAST MAIN STREET - STREET LEVEL BUFFERED BIKE LANE N. GOODMAN STREET TO FEDERAL STREET KINGSTON STREET TO CULVER ROAD



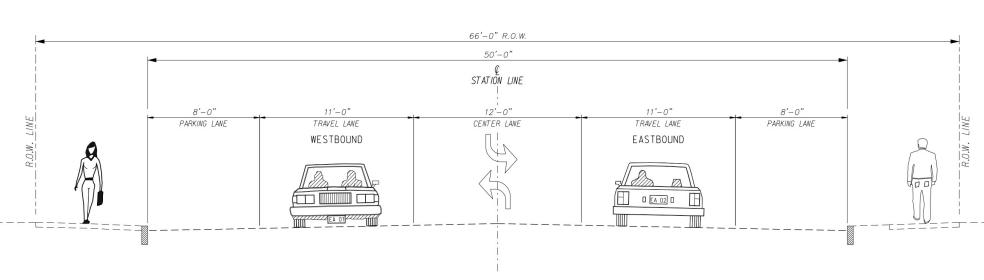
ALTERNATIVE 2 EAST MAIN STREET - SIDEWALK LEVEL ONE-WAY CYCLE TRACK N. GOODMAN STREET TO FEDERAL STREET KINGSTON STREET TO CULVER ROAD





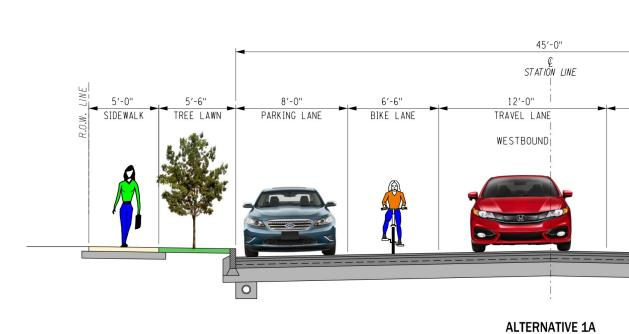
ALTERNATIVE 3 - SOUTH SIDE

EAST MAIN STREET - SIDEWALK LEVEL TWO-WAY CYCLE TRACK

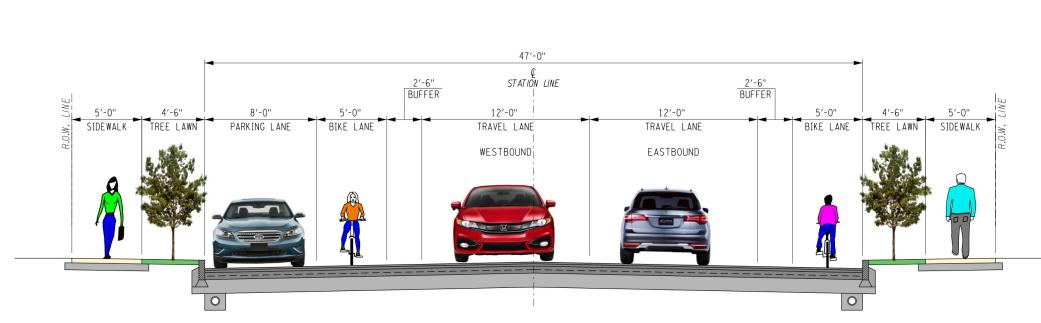


EXISTING SECTION EAST MAIN STREET - PARKING LANE





ALTERNATIVE 1B EAST MAIN STREET - STREET LEVEL BUFFERED BIKE LANE FEDERAL STREET TO KINGSTON STREET



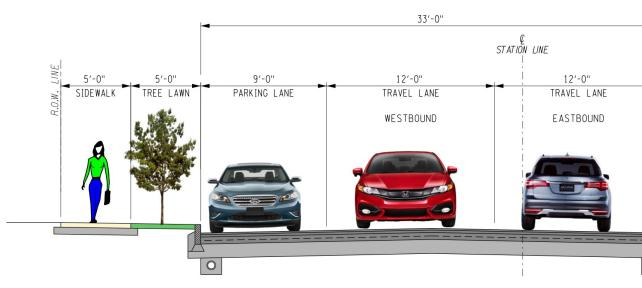
ALTERNATIVE 2

ALTERNATIVE 3 - SOUTH SIDE

EAST MAIN STREET - SIDEWALK LEVEL TWO-WAY CYCLE TRACK

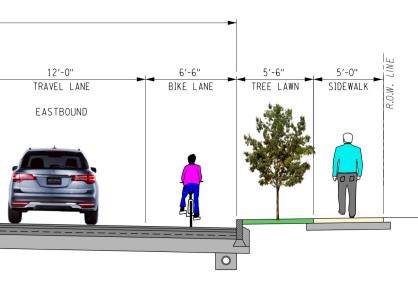
FEDERAL STREET TO KINGSTON STREET

33'-0" € STATION LINE 5'-0" 9'-0" CYCLE TRACK TREE LAWN PARKING LANE 12'-0" SIDEWAL WESTBOUND 0

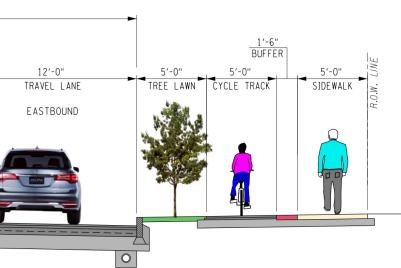




EAST MAIN STREET - CONVENTIONAL BIKE LANE FEDERAL STREET TO KINGSTON STREET



EAST MAIN STREET - SIDEWALK LEVEL ONE-WAY CYCLE TRACK FEDERAL STREET TO KINGSTON STREET



5'-0" 10'-0" TREE LAWN 2-WAY CYCLE TRACK