Genesee Gateway Park

(Erie Harbor Enhancements Phase 2)

Public Meeting #2 10.30.2019

City Project No. 17307 NYSDOS No. C1000714 & C1001367

This document was prepared with funding provided by the New York State Department of State under Title 11 of the Environmental Protection Fund.



ROCTHERIVERWAY Booklieve in the power of the genesee





Department of State





City of Rochester, NY Lovely A. Warren, Mayor Rochester City Council















Agenda

- 1. Project Orientation
- 2. Public Input Overview
- 3. Recent Activity
- 4. Schedule / Next Steps
- 5. Open House View Plans











Genesee Gateway Park

Project Components

- 1. Overall Long-Term Master Plan
- 2. Phase II Improvements

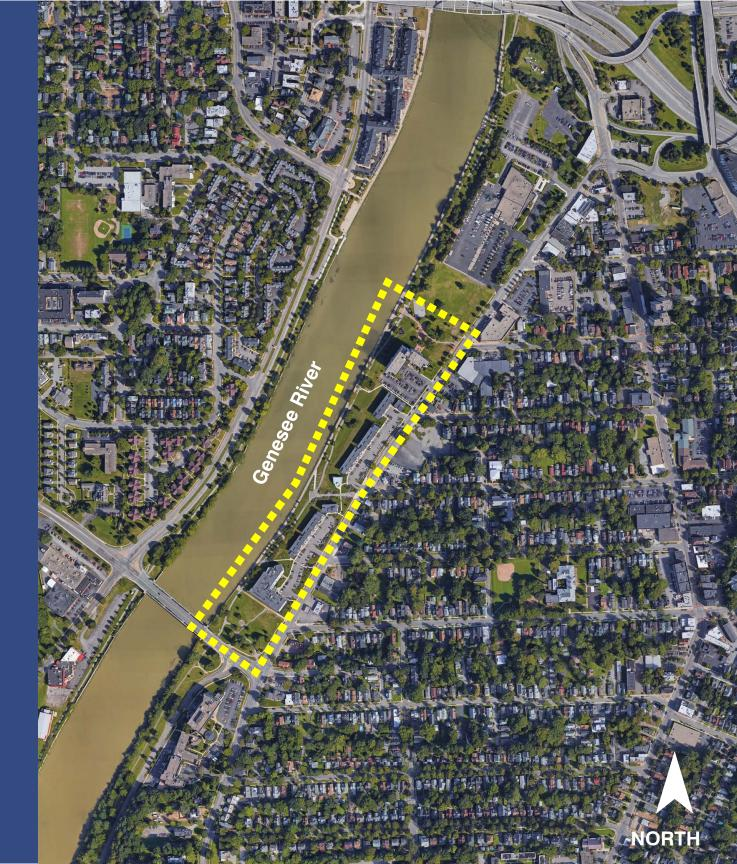
Based on available construction funding













Meetings To-Date

Public Engagement

- Community Forum 151 Mt Hope (3/29/2017)
- South Wedge Farm Market Event (10/5/2017)
- Public Intercept (10/21/2017)
- Survey #1: Program Development (Dec-Feb 2018)
- Hamilton Tenant Meeting (3/7/18)
- Survey #2: Concept Review (April to June 2018)

Advisory Committee

- PAC Meeting #1 (1/29/2018)
- PAC Meeting #2 (3/13/2018)
- PAC Meeting #3 (6/26/2018)
- PAC Meeting #4 (9/9/2019)

■ Public Meeting #1

- 3 Concepts
- Survey #2 introduced (Concepts)
- Combined concept #1 & #2 preference

Roc the Riverway

- Added project features / NY State funding
- Hand Carry Boat Launch
- Additional Survey, Geotechnical, Environmental investigations









Compiled Desires / Program

Based on complete stakeholder input to-date

- Kayak / Canoe Access
- Easy Access to the River
- Basketball Courts
- More Seating
- Playground (more fun)
- Flexible Plaza (Farmers Market)
- Grills
- Identity as a public park
- New Lighting
- Fix What Exists

- Water Spray Feature
- More Varied Planting Areas
- Contained Pollinator / Habitat Garden Areas
- Open Lawns
- Small Performance Space
- Maintain / Enhance Views
- New Signage and Wayfinding
- Riverway Trail Enhancements
- Trail Safety Improvements
- Continue Themes from Phase 1









Preference

- Public Meeting #1
- Survey #2

North End

South End





Recent Project Activity

- Hand Carry Launch Feasibility
 - Site constraints, launch types, design criteria, alternate concepts, concept level estimates
- RFD Coordination Emergency River Access
- Supplemental Investigations
 - Geotechnical, Environmental Investigations, Site Management Plan, Traffic / Access Review (151 Mt Hope), Bathymetric Survey
- Master Plan Revisions





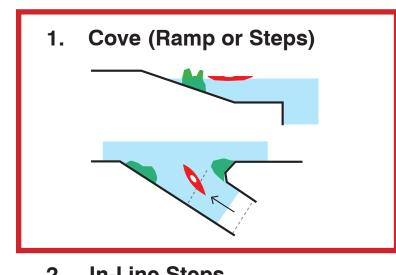




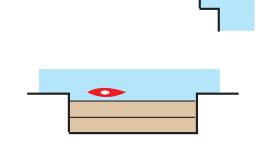
Hand Carry Launch **Feasibility**

- Permanent
- Durable / Maintainable
- Built Into River Wall
- Many Types of Users / Experience
- Level of Use
- Vehicular Parking / Access
- Potential RFD Use

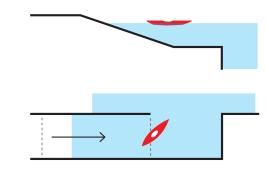
Cove with both ramp & dock preferred



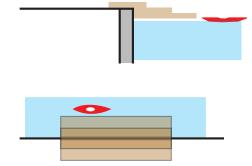
2. In-Line Steps



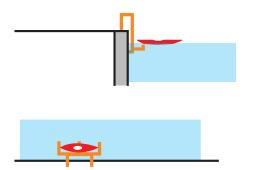
Ramp



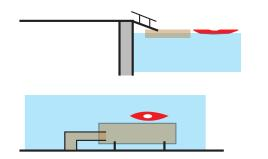
Cantilever Deck



Mechanical Lift



Floating Dock Product



Revised Master Plan

with Phase 2 Improvement Areas











Schedule / Next Steps

PRELIMINARY / SUPPLEMENTAL INVESTIGATIONS: August 2017 – January 2020 MASTER PLAN / **SCHEMATIC DESIGN:** _ February 2018 - October 2019 Public Engagement: October 2017 – June 2018 Public Meeting #1: **April 2018** Public Meeting #2: October 2019 PRELIMINARY PLANS: **November 2019 – March 2020** Public Meeting #3 March 2020 **FINAL DESIGN: April 2020 – October 2020** June – November 2020 Permitting: BID / AWARD: _ **November 2020 – March 2021** April – November 2021 **CONSTRUCTION:**









Open House: View Plans on Display

















