

STREET	LIMITS				
ALLEN ST	MONTGOMARY AL	STATE ST	1		
ANDREWS ST	STATE ST	N WATER ST	1		
ANDREWS ST	N CLINTON AVE	N CHESTNUT ST	3		
BROADWAY	LAWN ST	EAST AVE	3		
N CHESTNUT ST	E MAIN ST	ANDREWS ST	5		
NORTH ST	ANDREWS ST	DELEVAN ST	6		
CHURCH ST	N PLYMOUTH AVE	STATE ST	7		
COURT ST	SOUTH AVE	CHESTNUT ST	8		
FITZHUGH ST	PARKING GARAGE	W MAIN ST	10		
IRVING PL	W BROAD ST	W MAIN ST	12		
MONTGOMERY AL	CHURCH ST	ALLEN ST	12		
W MAIN ST	W BROAD ST	N PLYMOUTH AVE	13		
S PLYMOUTH AVE	EXCHANGE BLVD	TROUP ST	14		
SPRING ST	S PLYMOUTH AVE	GOLDSMITH PL	16		
GOLDSMITH PL	SPRING ST	W BROAD ST	17		
SCHOOL AL	W MAIN ST	W BROAD ST	18		
S WASHINGTON ST	SPRING ST	W MAIN ST	18		
WOODBURY BLVD	SOUTH AVE	N CHESTNUT ST	19		
ATLANTIC AVE	CROUCH ST	CULVER ROAD	21		
BROOKS AVE	CITY LINE	GENESEE PARK BVLD	23		
FRANKLIN ST	FRANKLIN CT	ANDREWS ST	24		
EAST HENRIETTA RD	SOUTH AVE	MT HOPE	25		
MT HOPE AVE	HICKORY ST	ALEXANDER ST	27		
N CHESTNUT ST	EAST AVE	E MAIN ST	29		
JOSEPH AVE	UPPER FALLS BLVD	CLIFFORD AVE	30		

# CITY OF ROCHESTER, NEW YORK DEPARTMENT OF ENVIRONMENTAL SERVICES

STREET IMPROVEMENT PROGRAM

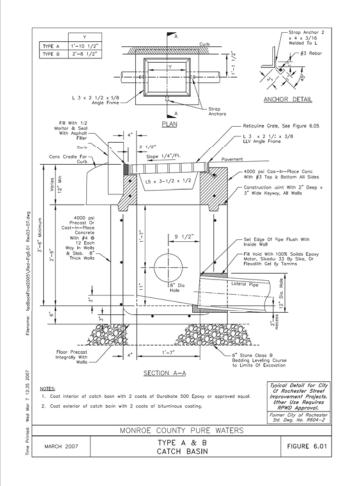
# MILLING AND RESURFACING PROGRAM 2014

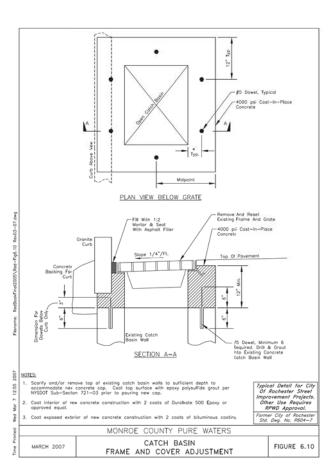
PROJECT LENGTH 2.44 MILES PN 14112

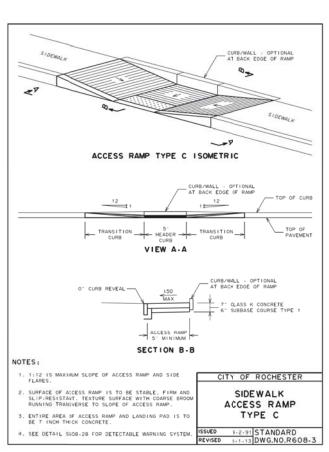
6/12/14

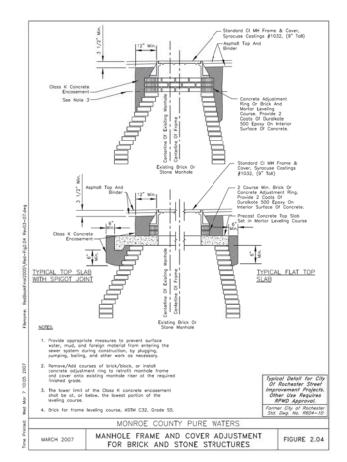
FACING 4

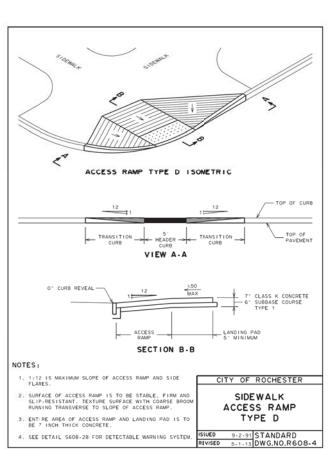
MILLING & RESURFA PROGRAM 2014 PN 14112

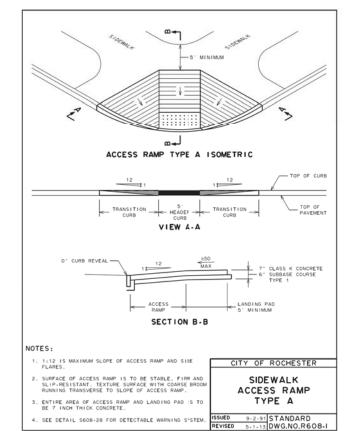


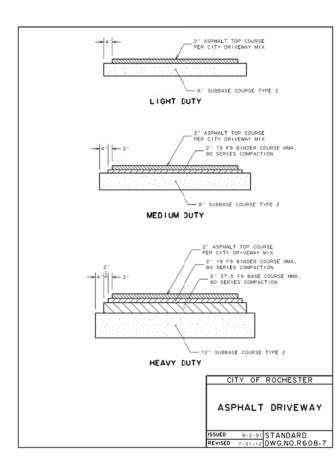







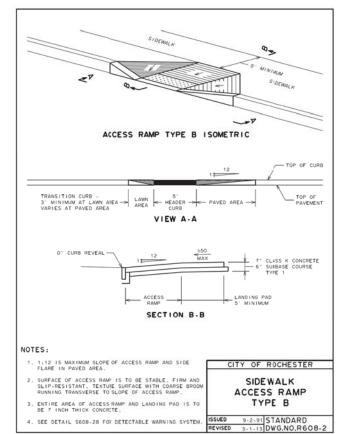


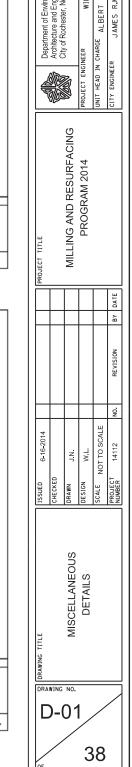


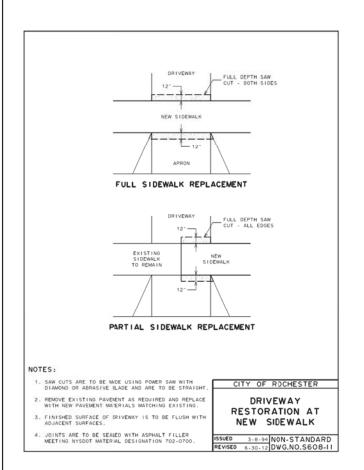


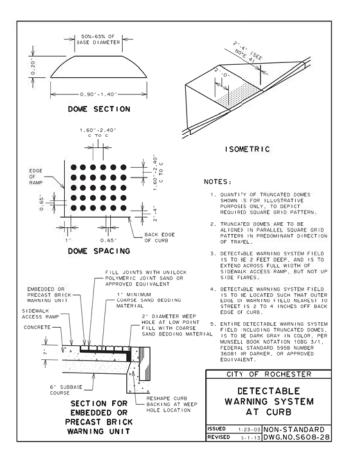


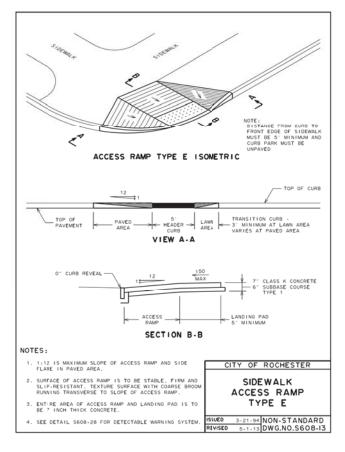
BID

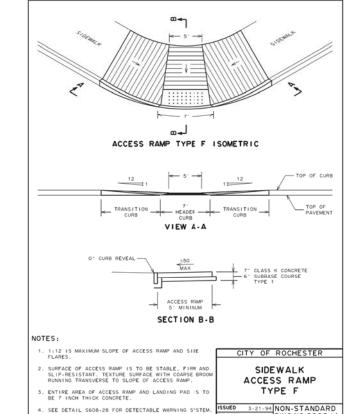


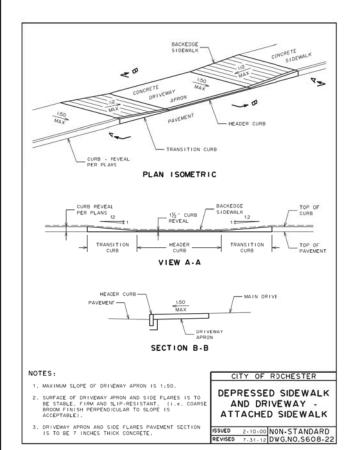


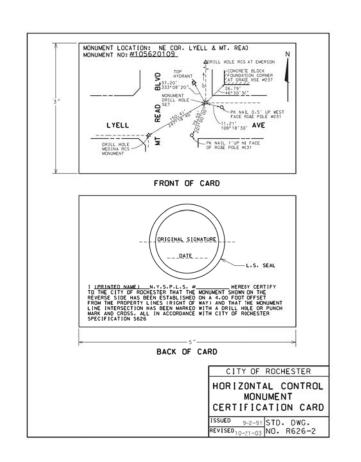


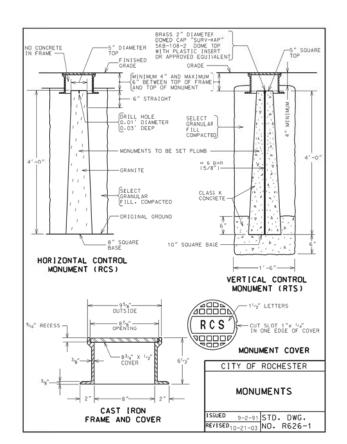


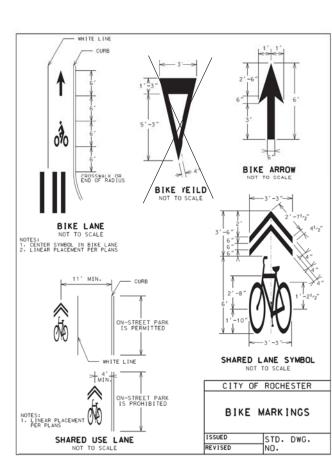


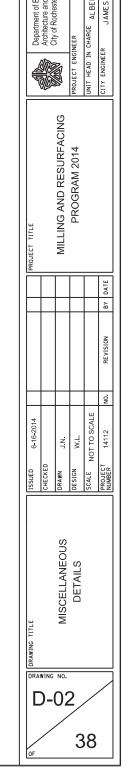








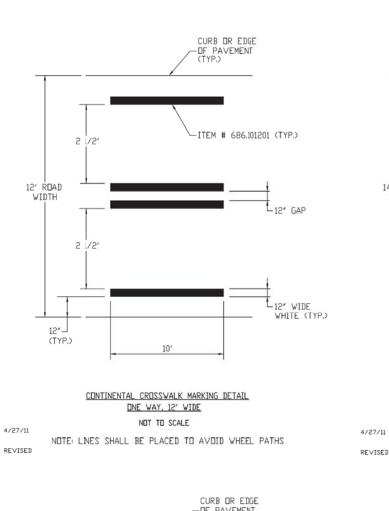


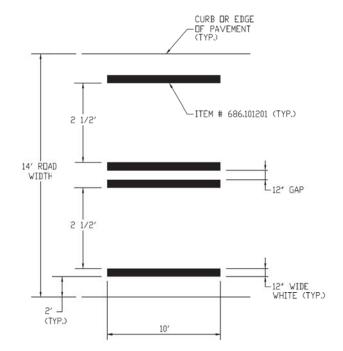


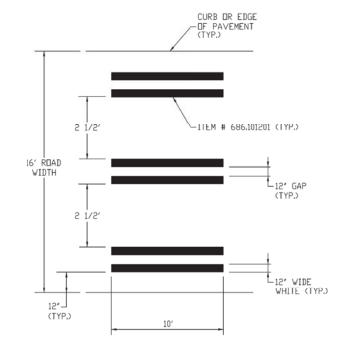













# CONTINENTAL CROSSWALK MARKING DETAIL ONE WAY, 14' WIDE

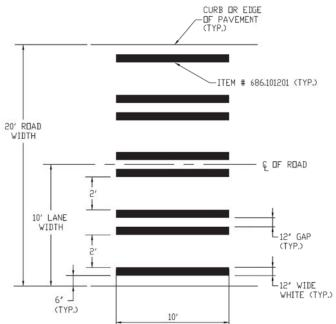
NOT TO SCALE

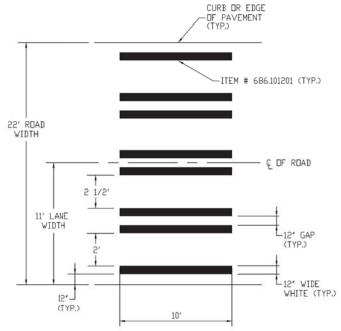
NOTE: LINES SHALL BE PLACED TO AVOID WHEEL PATHS

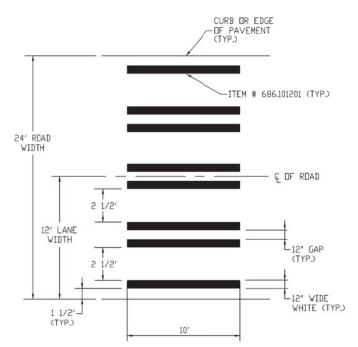


NOT TO SCALE

NOTE: LINES SHALL BE PLACED TO AVOID WHEEL PATHS







#### CONTINENTAL CROSSWALK MARKING DETAIL TWO WAY, 20' WIDE

NOT TO SCALE

NOTE: LINES SHALL BE PLACED TO AVOID WHEEL PATHS

## CONTINENTAL CROSSWALK MARKING DETAIL TWO WAY, 22' WIDE

NOT TO SCALE

REVISED

NOTE: LINES SHALL BE PLACED TO AVOID WHEEL PATHS

# CONTINENTAL CROSSWALK MARKING DETAIL TWO WAY, 24' VIDE

NOT TO SCALE

4/27/11

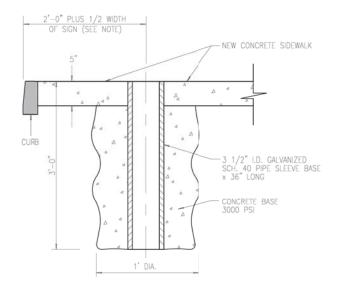
NOTE: LINES SHALL BE PLACED TO AVOID WHEEL PATHS REVISED

PROJECT TITLE		MILLING AND RESURFACING	PROGRAM 2014		
					> a
					Ľ
					101017170
					Ş
6-16-2014	CHECKED MCDOT	MCDOT	MCDOT	SCALE NOT TO SCALE	PROJECT 44442
ISSUED	СНЕСКЕ	DRAWN	DESIGN	SCALE	PROJEC
DRAWING TITLE	CONTINENTAL CROSSWALK	e DETAILS	MONROE COUNTY DEPARTMENT   DESIGN MCDOT	OF TRANSPORTATION	
URA	WING	NO.	1	/	/
	–ע	' <u>ں</u>	+		
OF	/		3	8	

BID

NOTE:

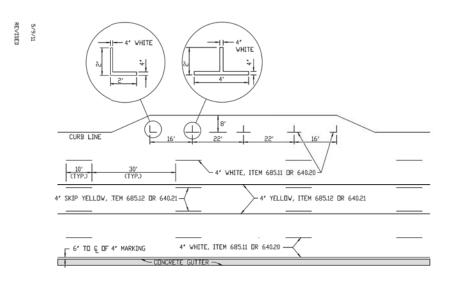
IF THERE IS ANY QUESTIONS REGARDING THE FINAL, ACCEPTABLE LOCATION FOR A SIGN SLEEVE, PLEASE CALL MONROE COUNTY DOT AT 753-7750 AND REQUEST ASSISTANCE.



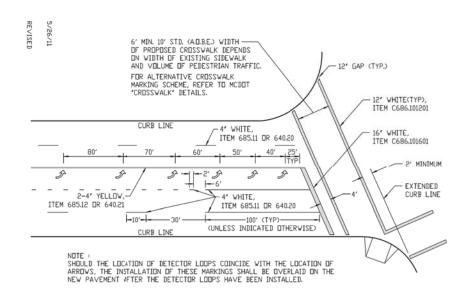
SIGN POST SLEEVE BASE INSTALLATION NOT TO SCALE

12/19/13

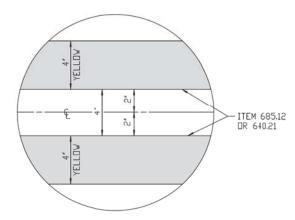
REVISED



PAVEMENT MARKINGS - LONG LINES NOT TO SCALE



PAVEMENT MARKINGS AT INTERSECTION NOT TO SCALE



DOUBLE YELLOW CENTERLINE NOT TO SCALE

4/27/11

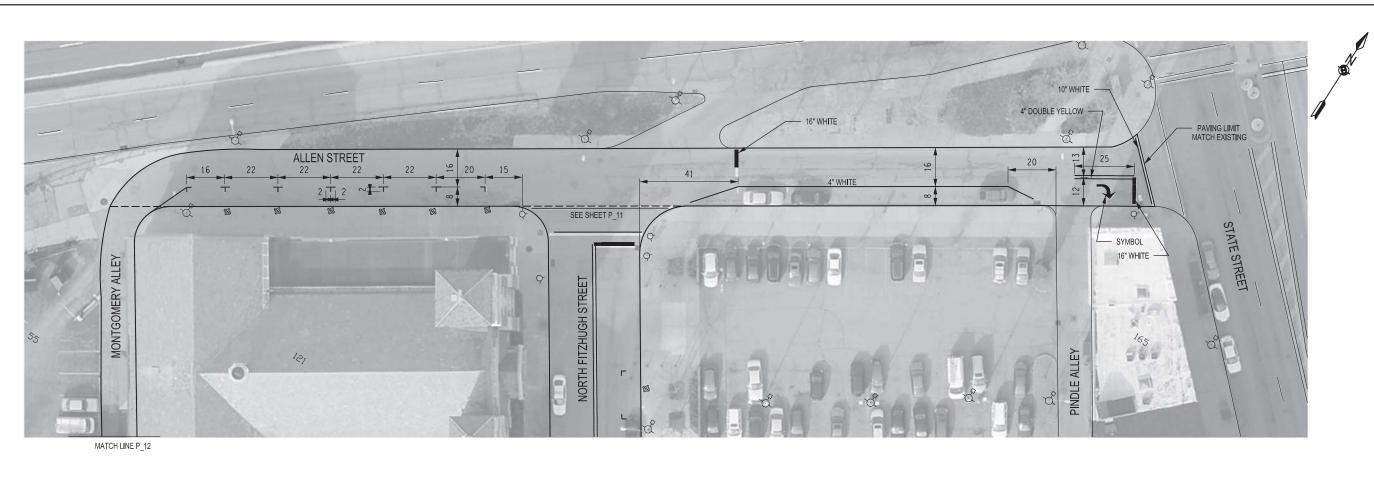
REVISED


BID

MILLING AND RESURFACING PROGRAM 2014


MISCELLANEOUS
DETAILS
MONROE COUNTY DEPARTMENT
OF TRANSPORTATION

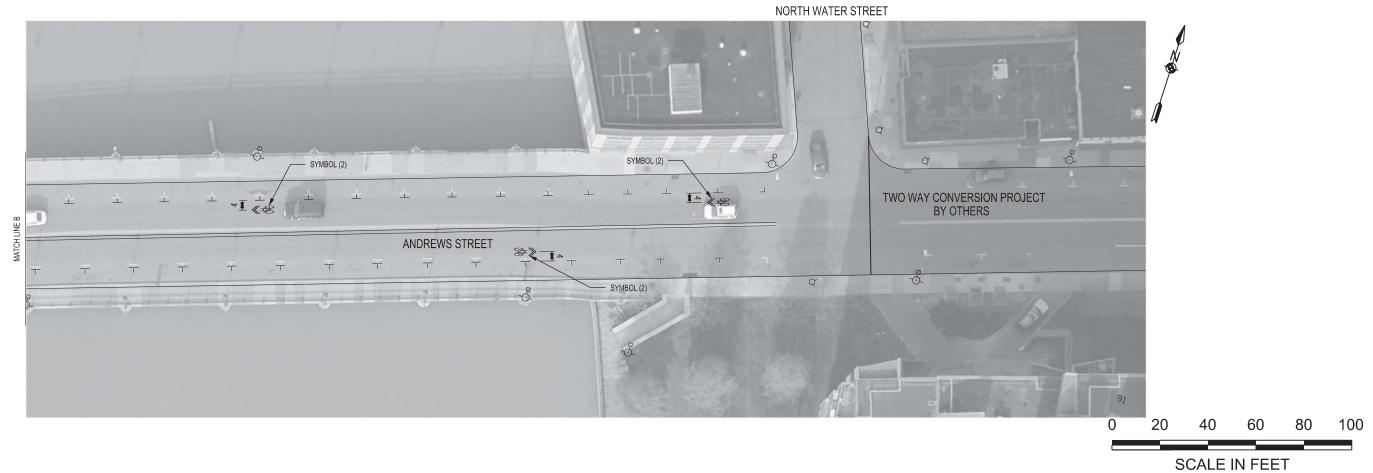
DRAWING NO. 38







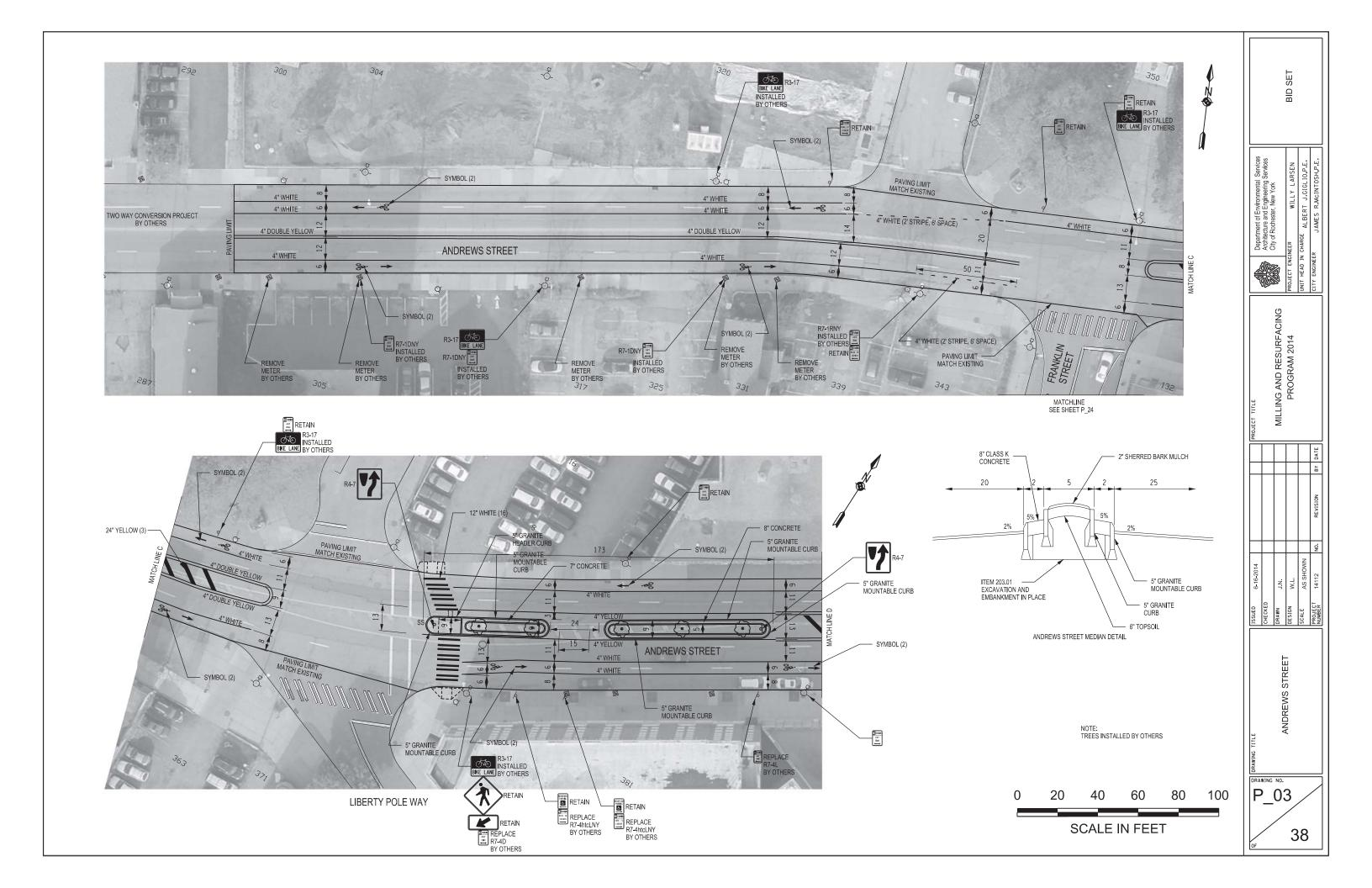








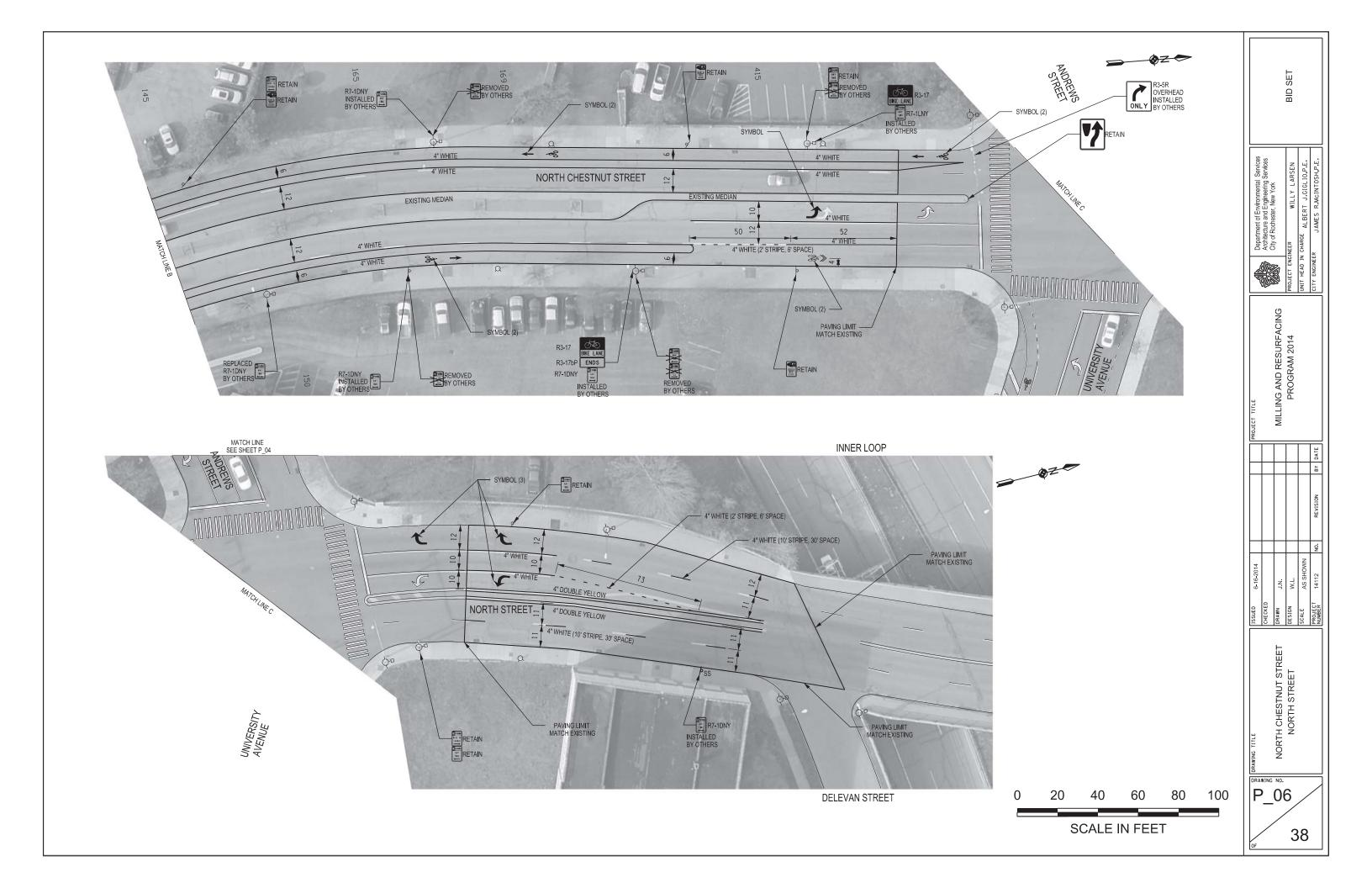
ANDREWS STREET PAVEMENT MARKINGS ONLY

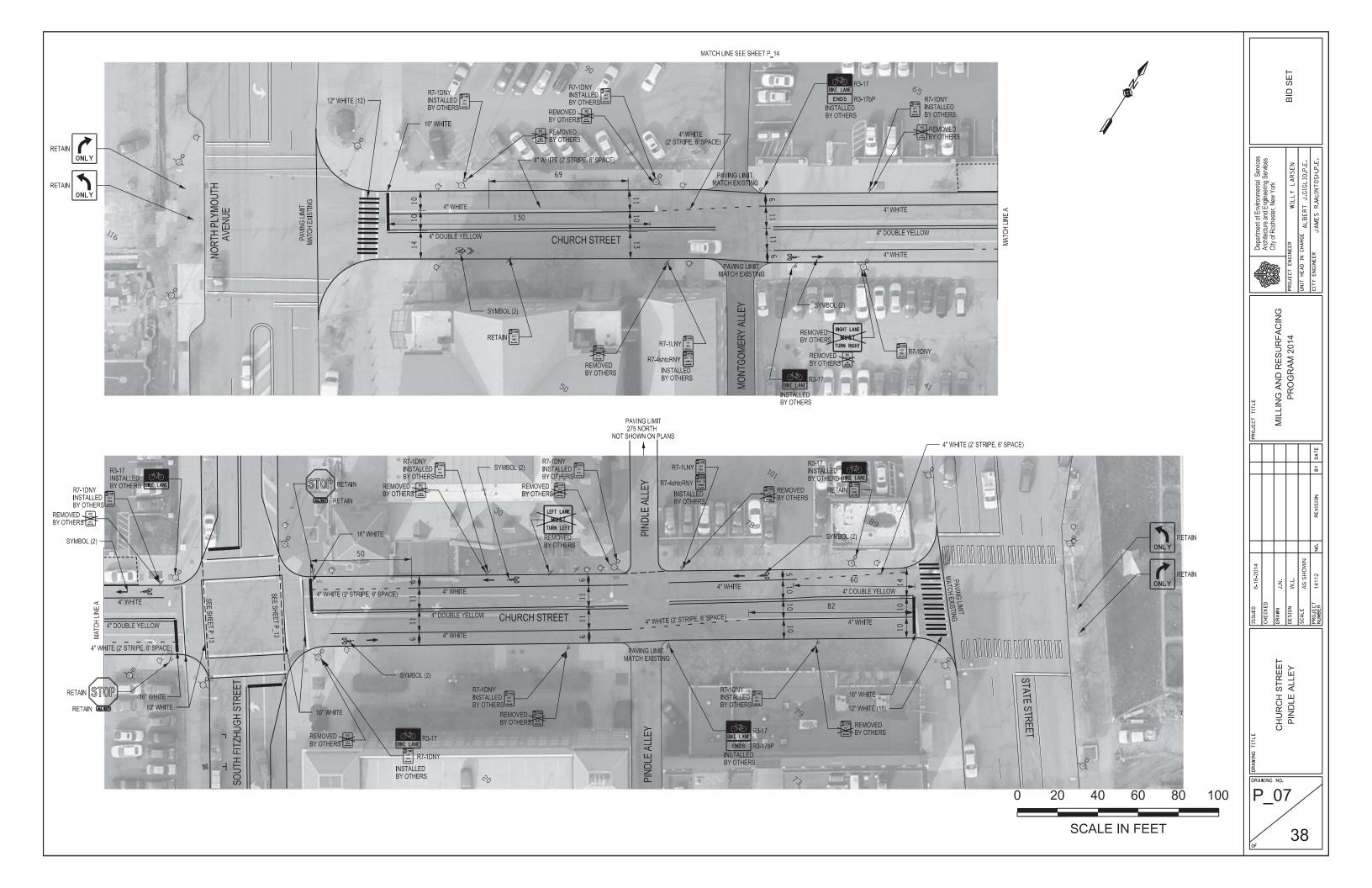
P\_02 38

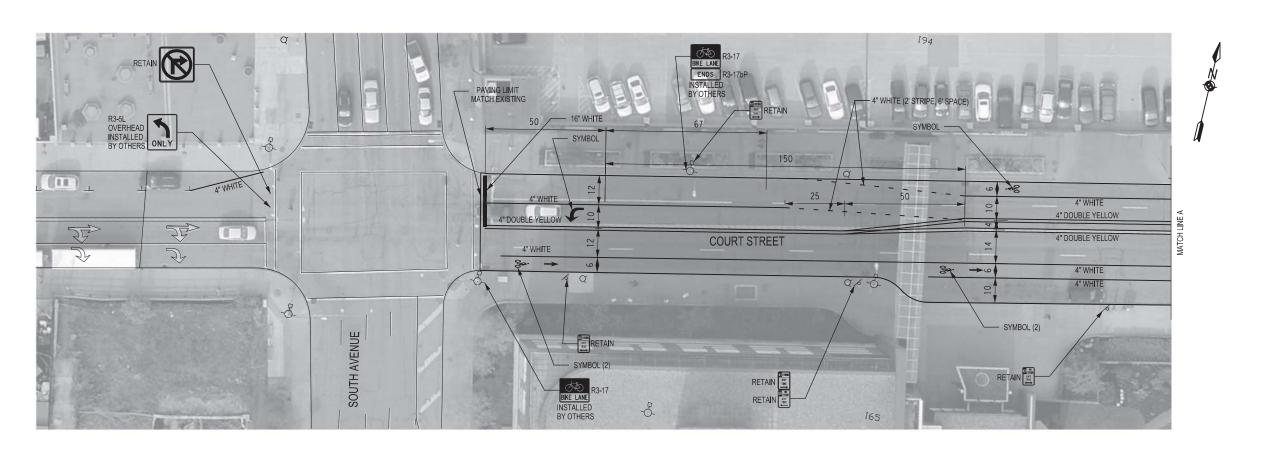


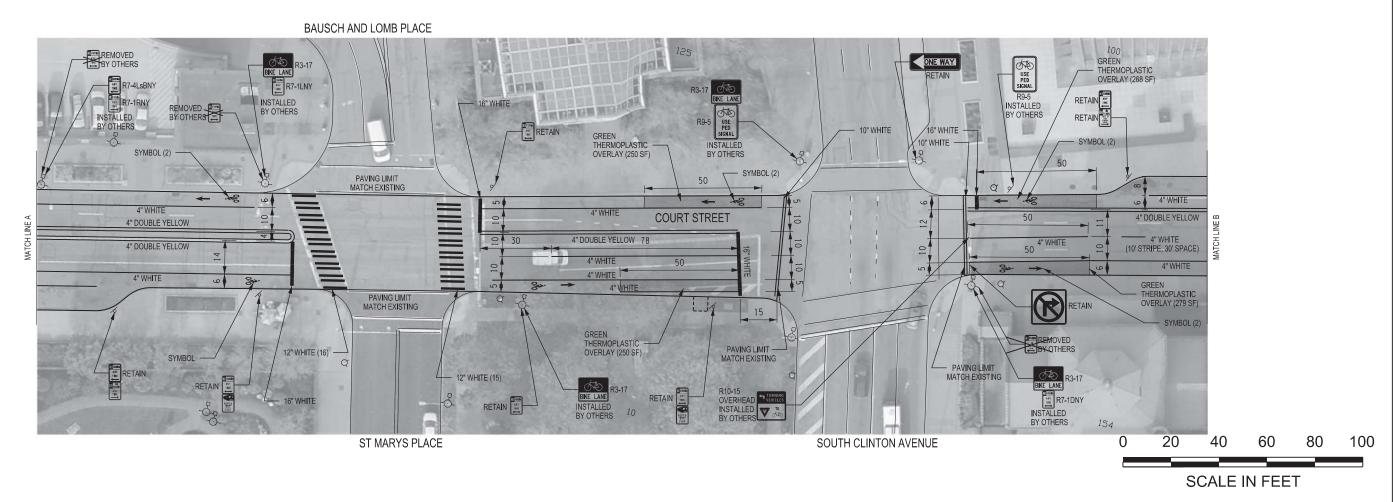






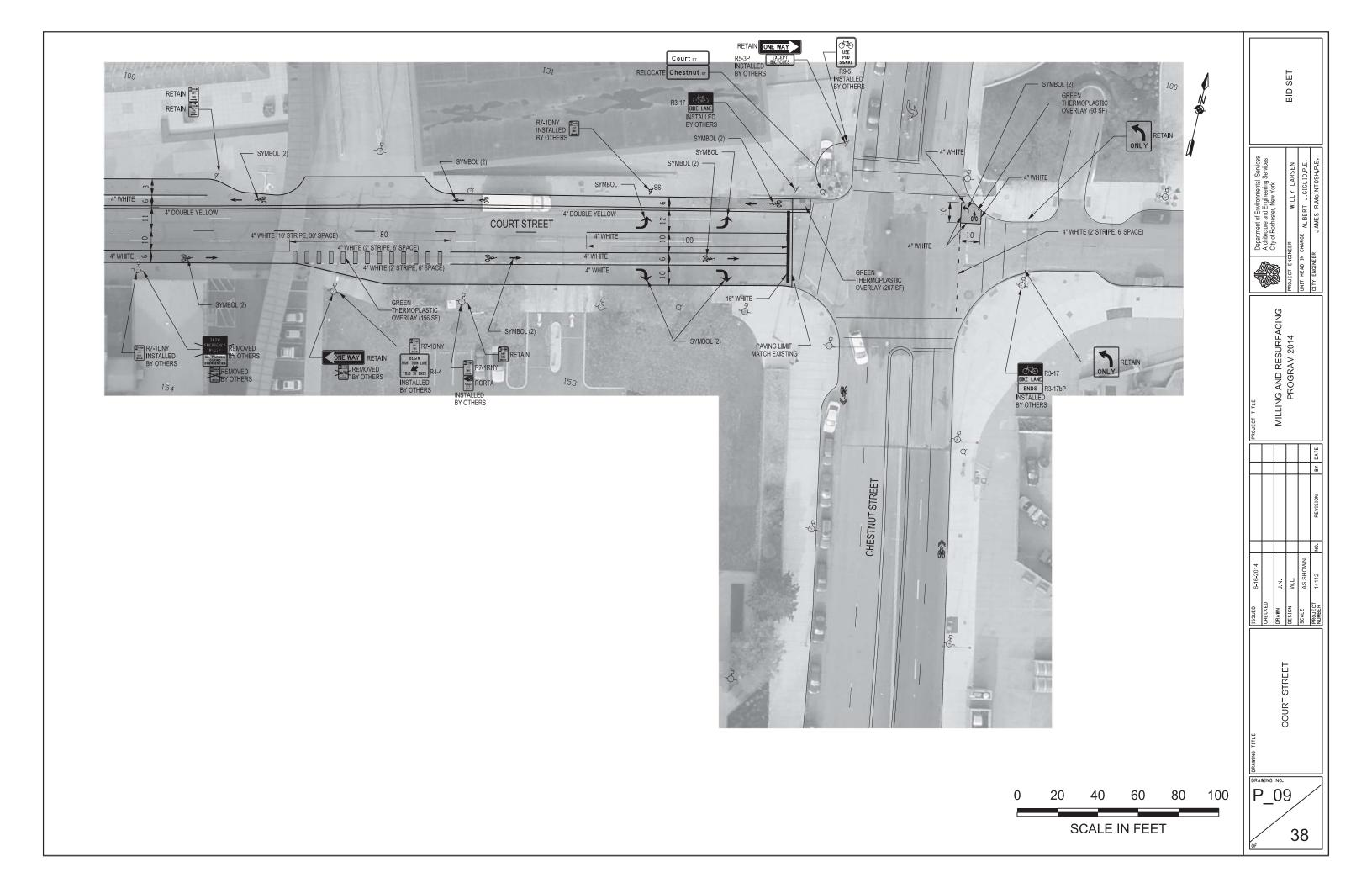


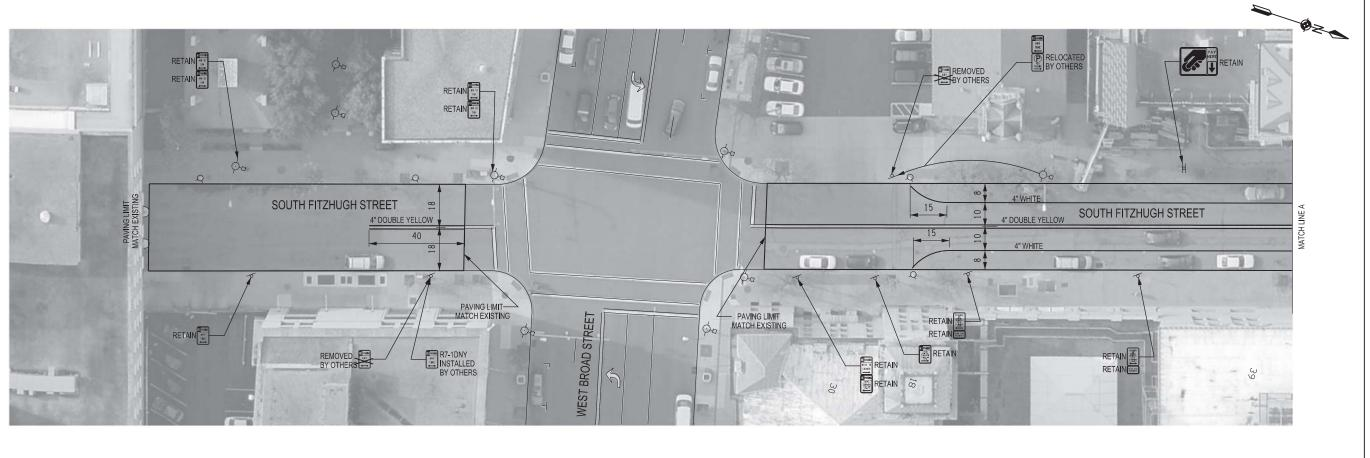


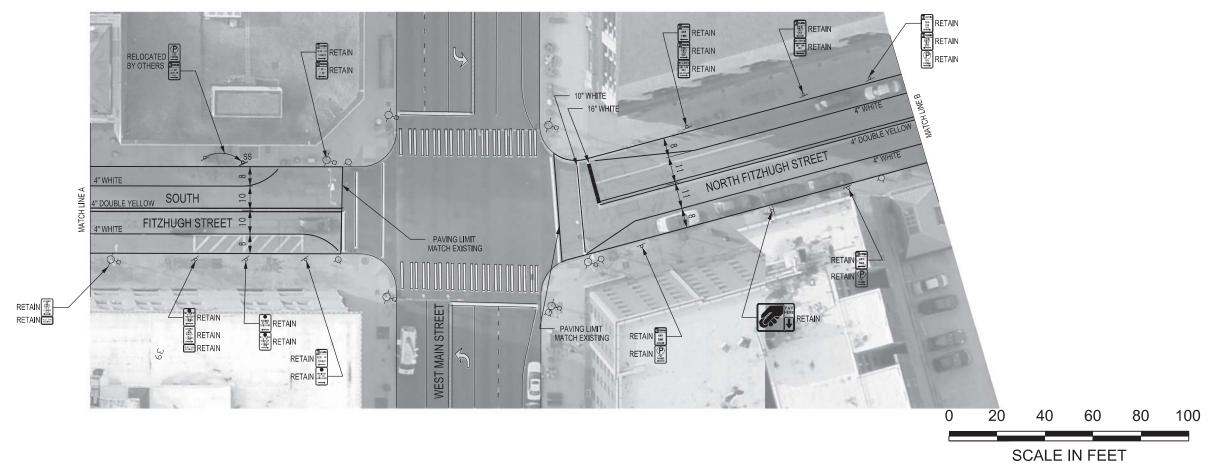



SET BID MILLING AND RESURFACING PROGRAM 2014 DRAWING NO. P\_08

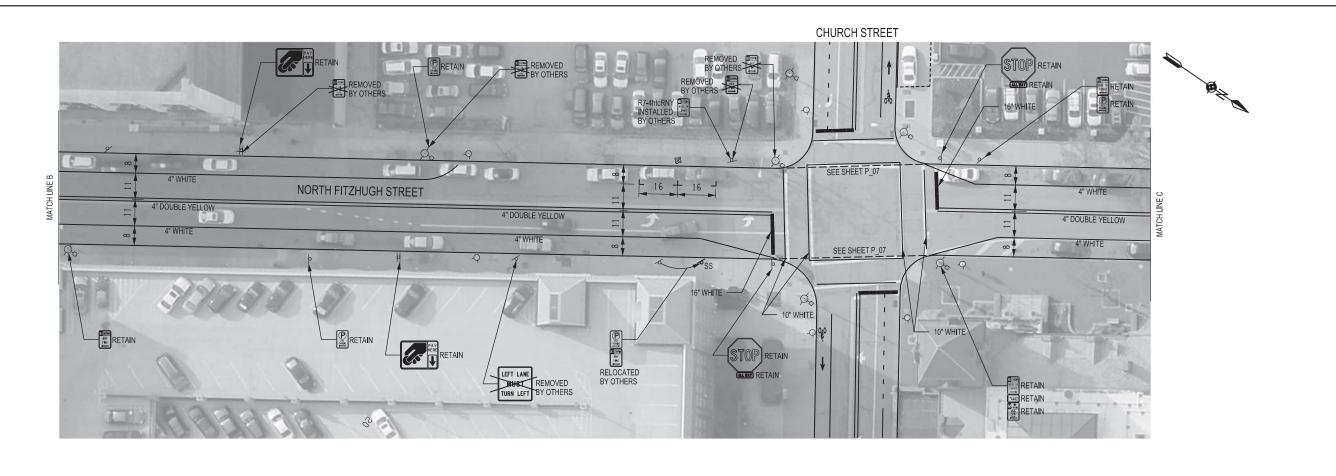
38

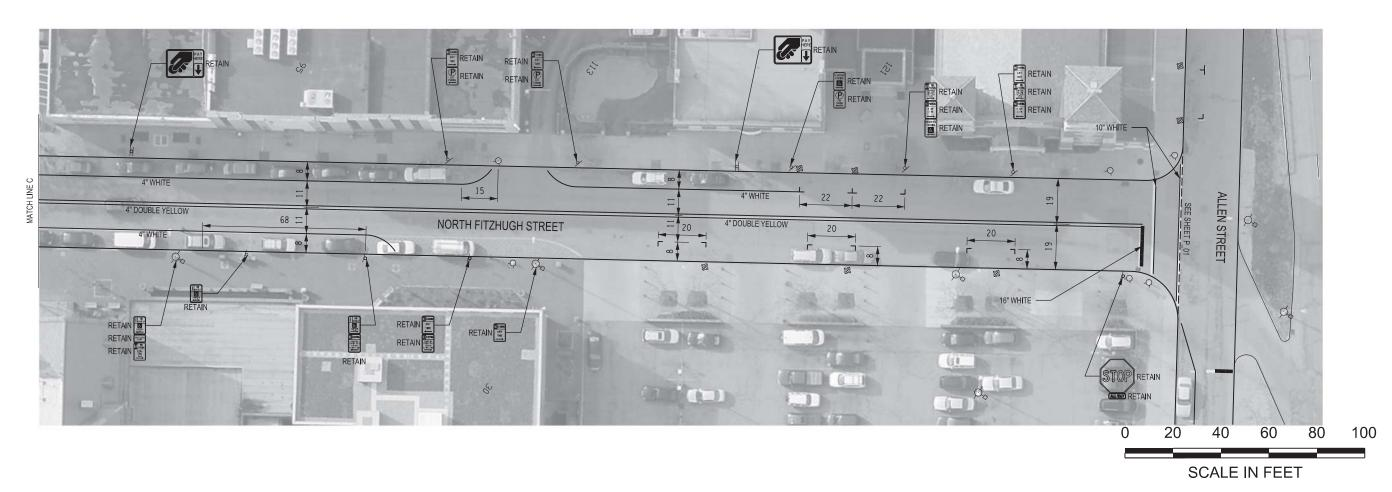










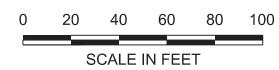




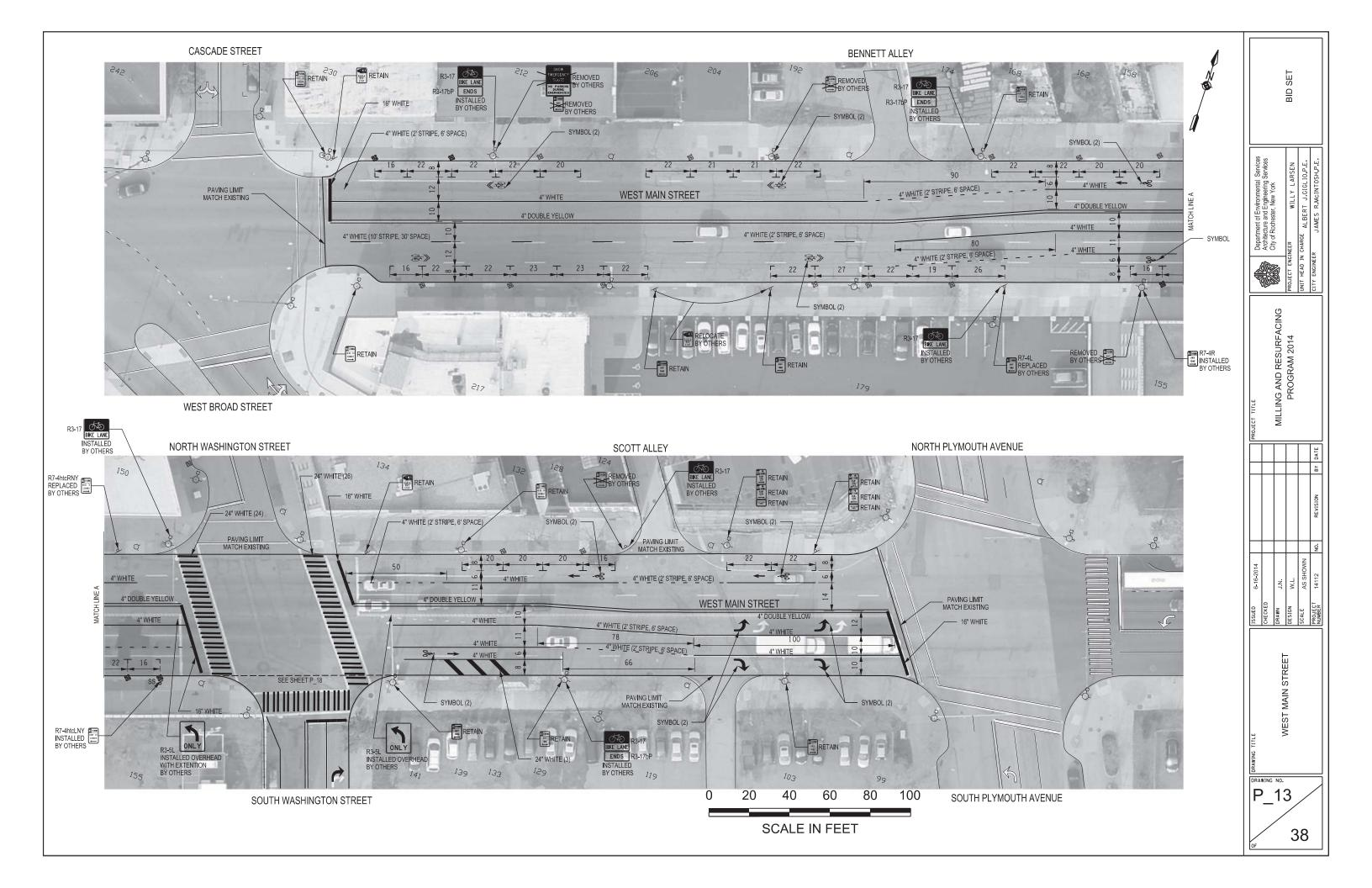
DRAWING NO. P\_11 38

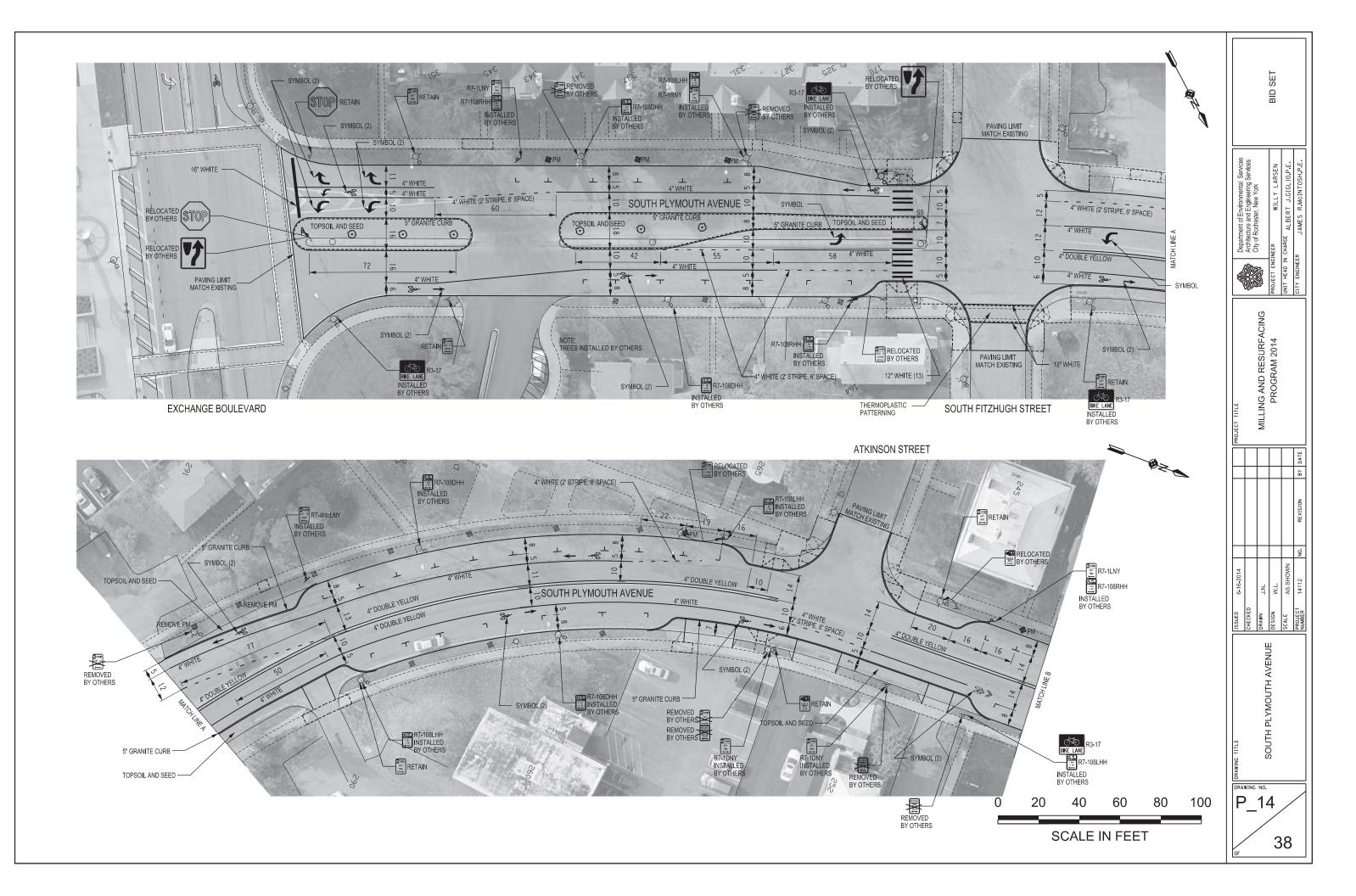


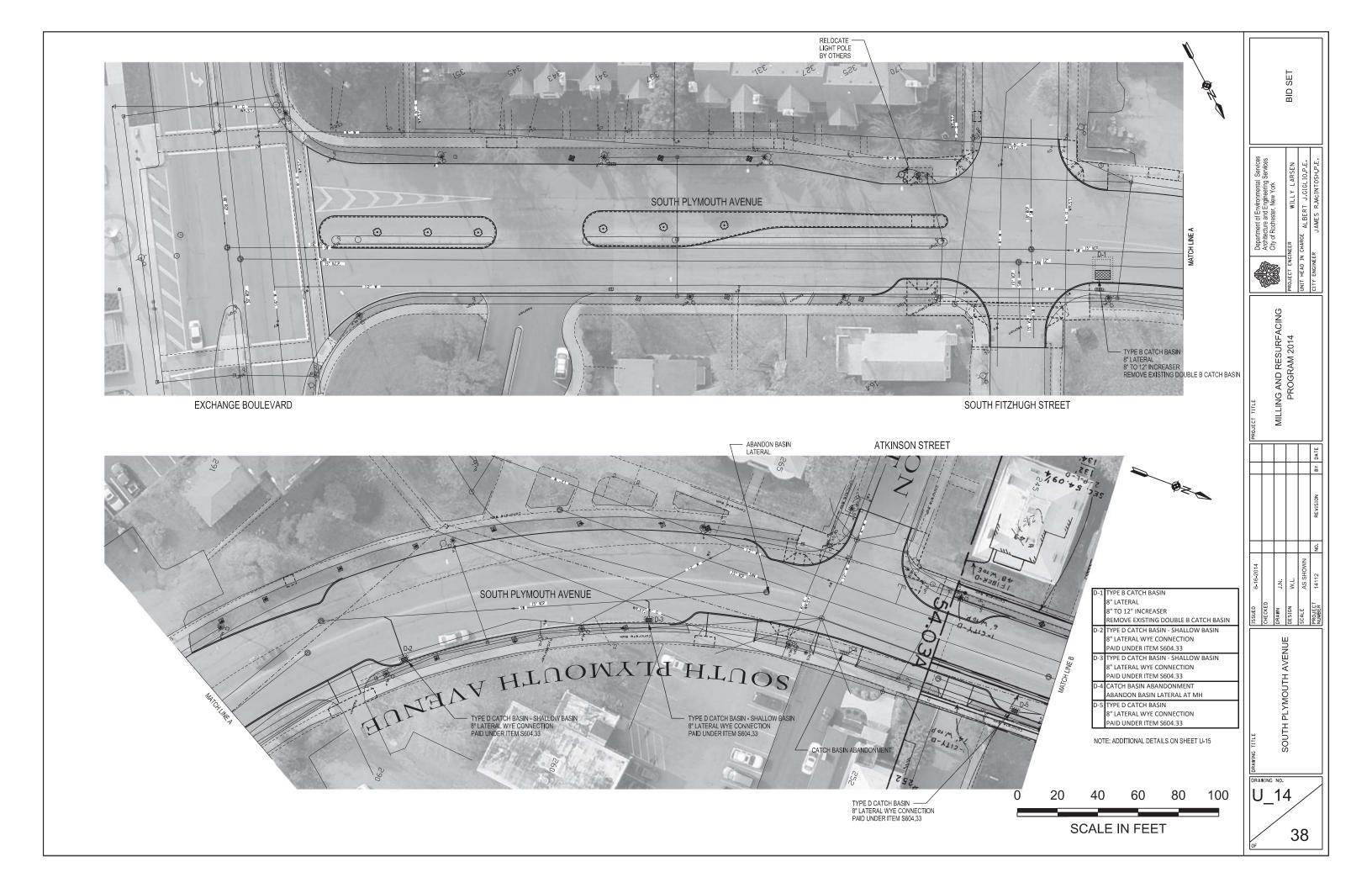


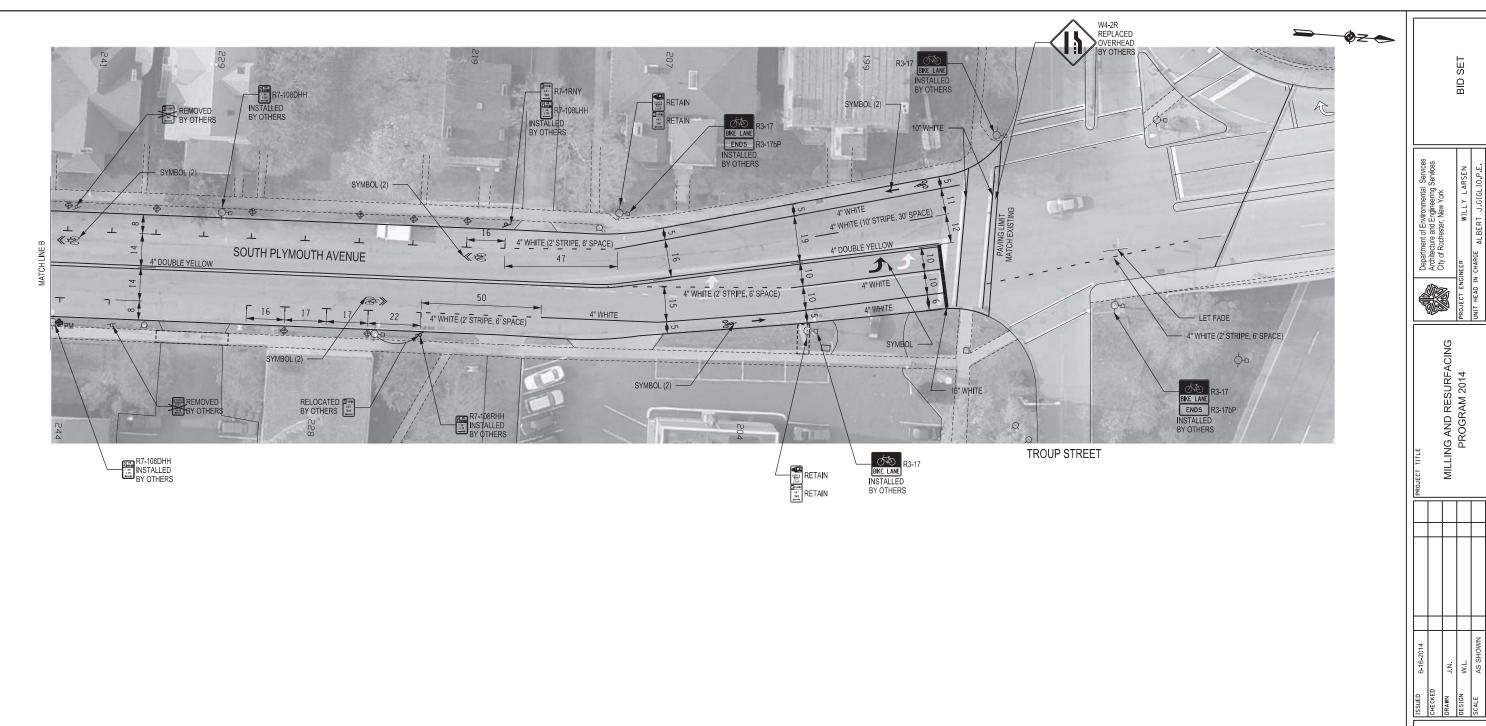


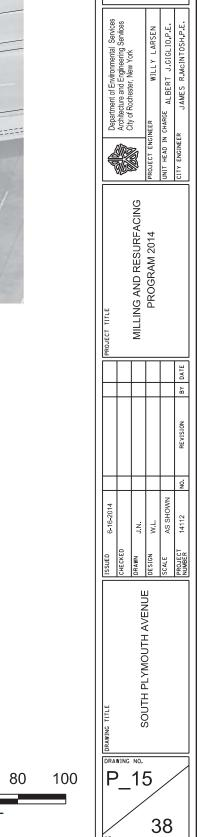
Department of Environmental Se Architecture and Engineering Ser City of Rochester, New York			PROJECT ENGINEER WILLY LARS	UNIT HEAD IN CHARGE ALBERT J.GIGLIO,	ER JAMES R.MCINTOSH,				
				UNIT HEAD IN	CITY ENGINEER				
PROJECT TITLE	G AND RESURFACING PROGRAM 2014								
					BY DATE				
					B				
					REVISION				
					NO.				
6-16-2014		J.N.	W.L.	AS SHOWN	PROJECT 14112 NUMBER 14112				
ISSUED	СНЕСКЕО	DRAWN	DESIGN	SCALE	PROJECT NUMBER				
RAWING TITLE	DRAWING TITLE  IRVING PLACE  MONTGOMERY ALLEY								
置 DRAI	WING	NO.			$\dashv$				
P_12 /									






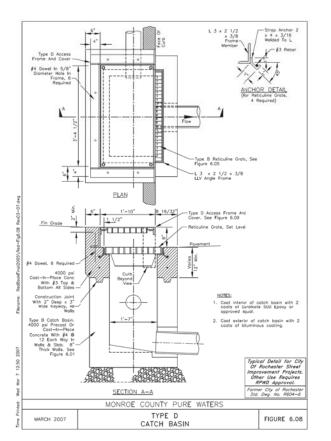


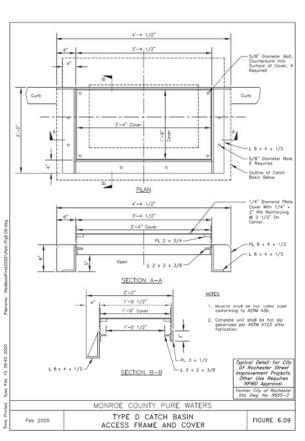


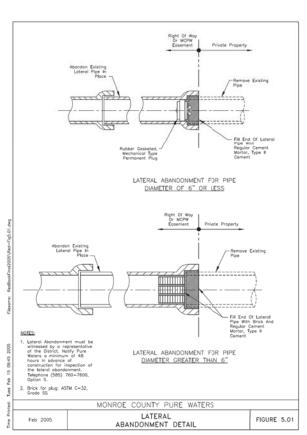


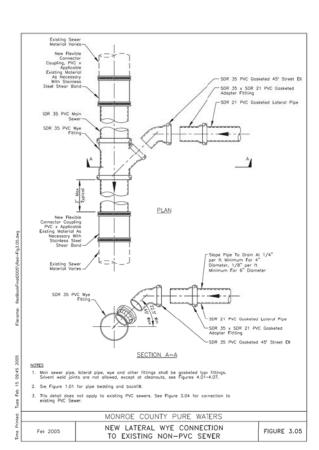
SCALE IN FEET



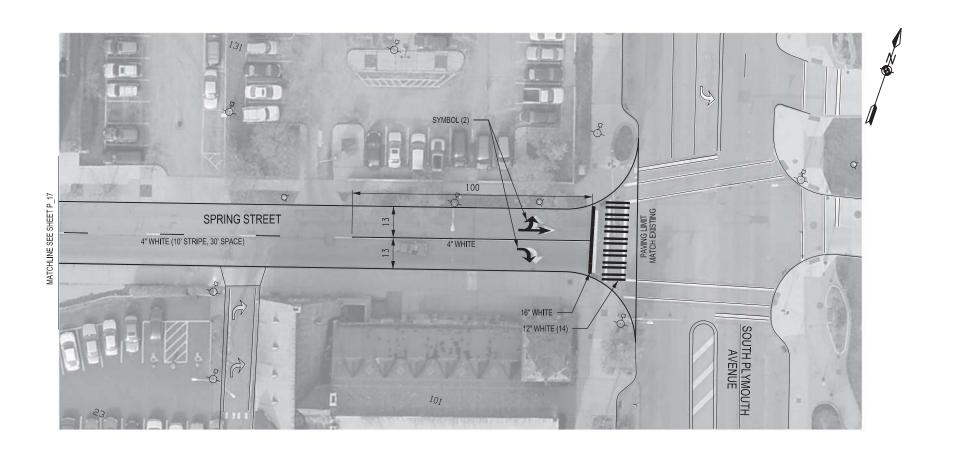








BID SE						
Department of Environmental Services	Architecture and Engineering Services	Oily Oil (Oollestei), INGW TOIN	GINEER WILLY LARSEN	UNIT HEAD IN CHARGE ALBERT J.GIGLIO,P.E.	ER JAMES R.McINTOSH,P.E.	
			PROJECT ENGINEER	UNIT HEAD	CITY ENGINEER	
PROJECT TITLE	MILLING AND RESURFACING PROGRAM 2014					
					BY DATE	
					В	
					REVISION	
				z	NO.	
6-16-2014		N.	W.L.	AS SHOWN	14112	
ISSUED	CHECKED	DRAWN	DESIGN	SCALE	PROJECT NUMBER	
DRAWING TITLE SOUTH PLYMOUTH AVENUE						
DRA	WING	NO.			_	
J	_		_			
38 OF						



MILLING AND RESURFACING PROGRAM 2014 SPRING STREET

P\_16

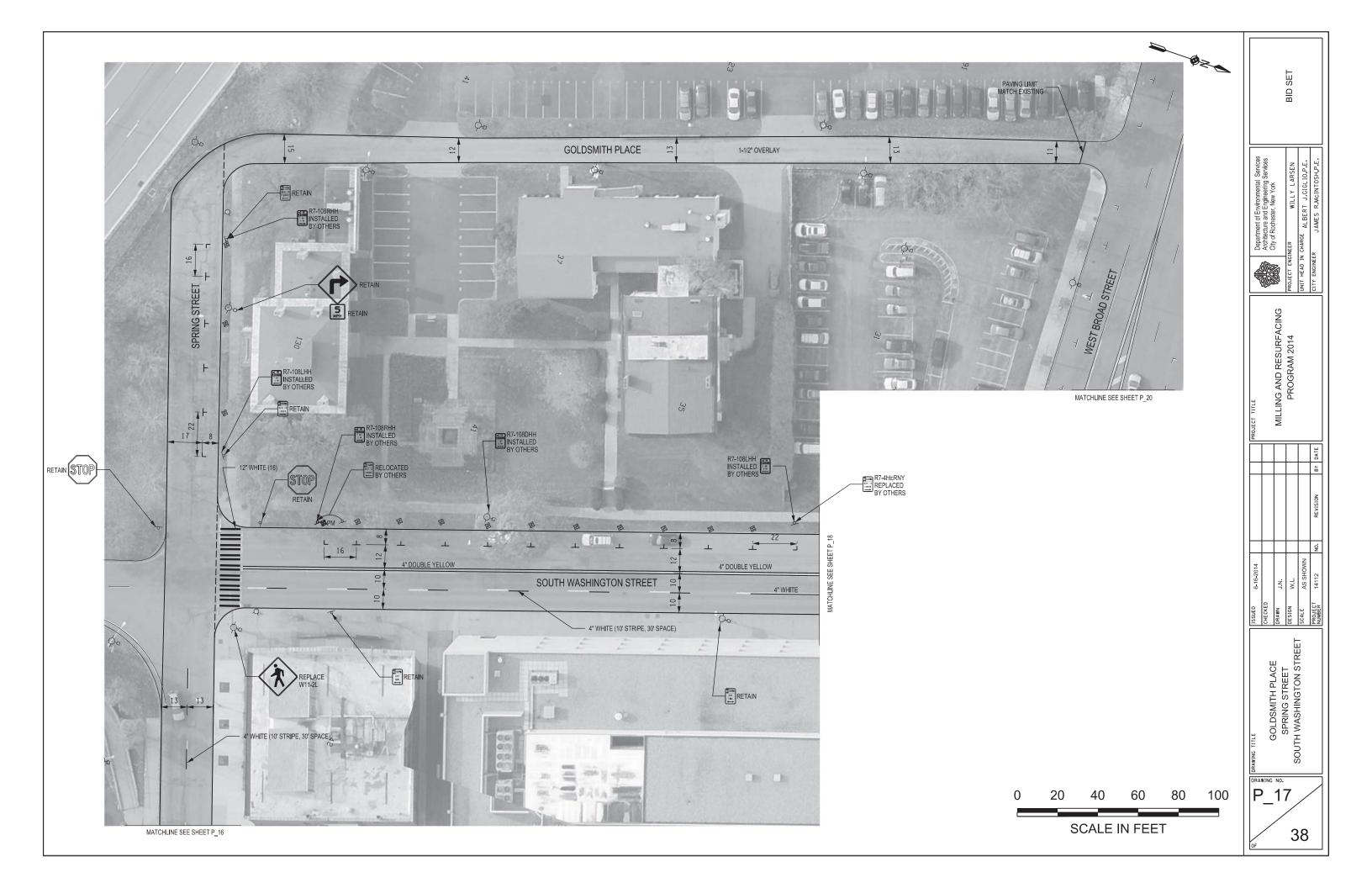
38


60

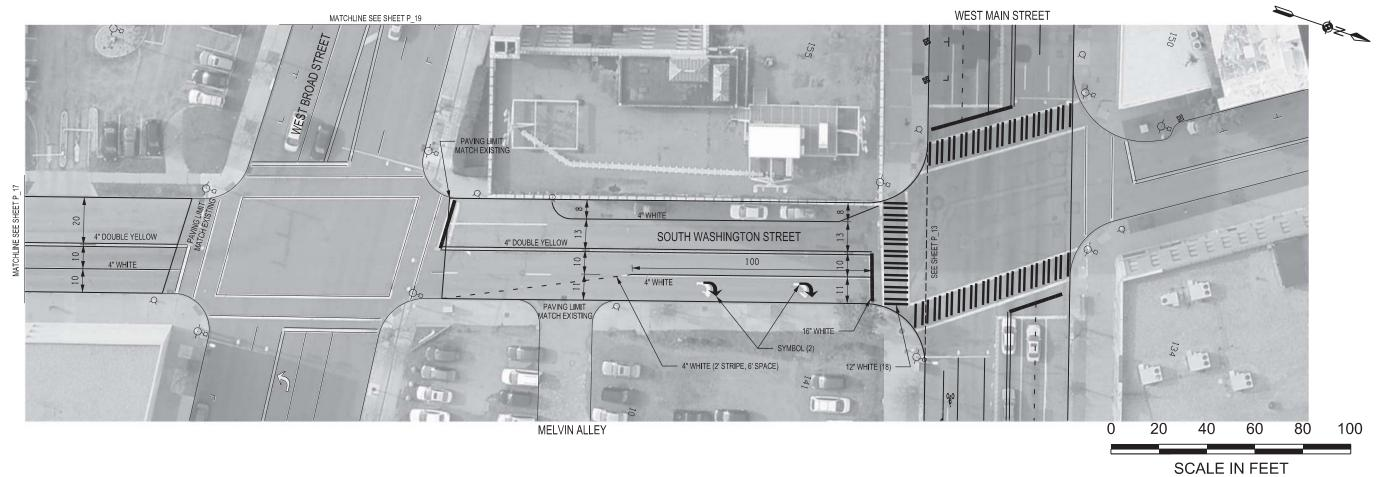
SCALE IN FEET


80 100

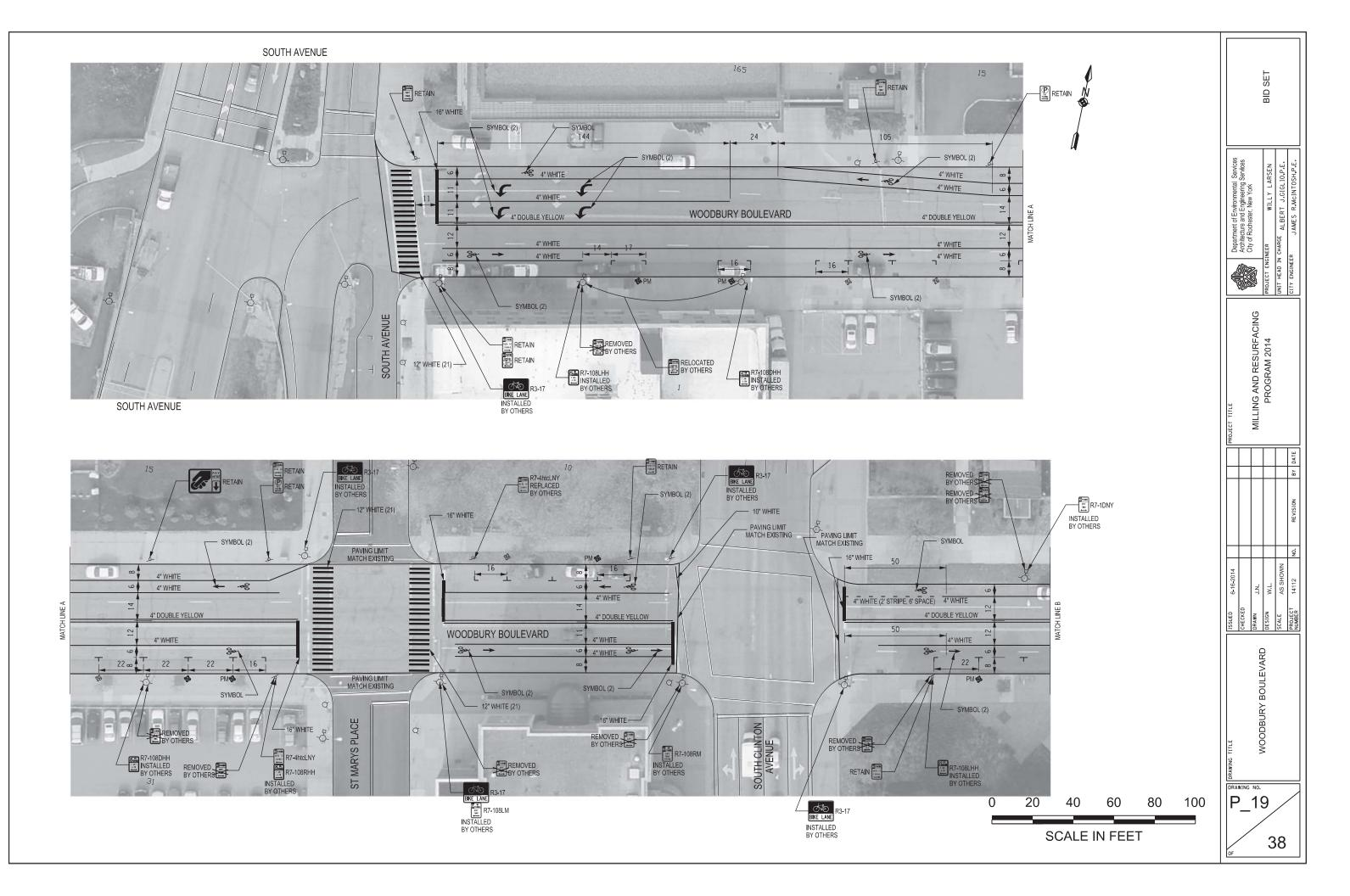
DRAWING NO.

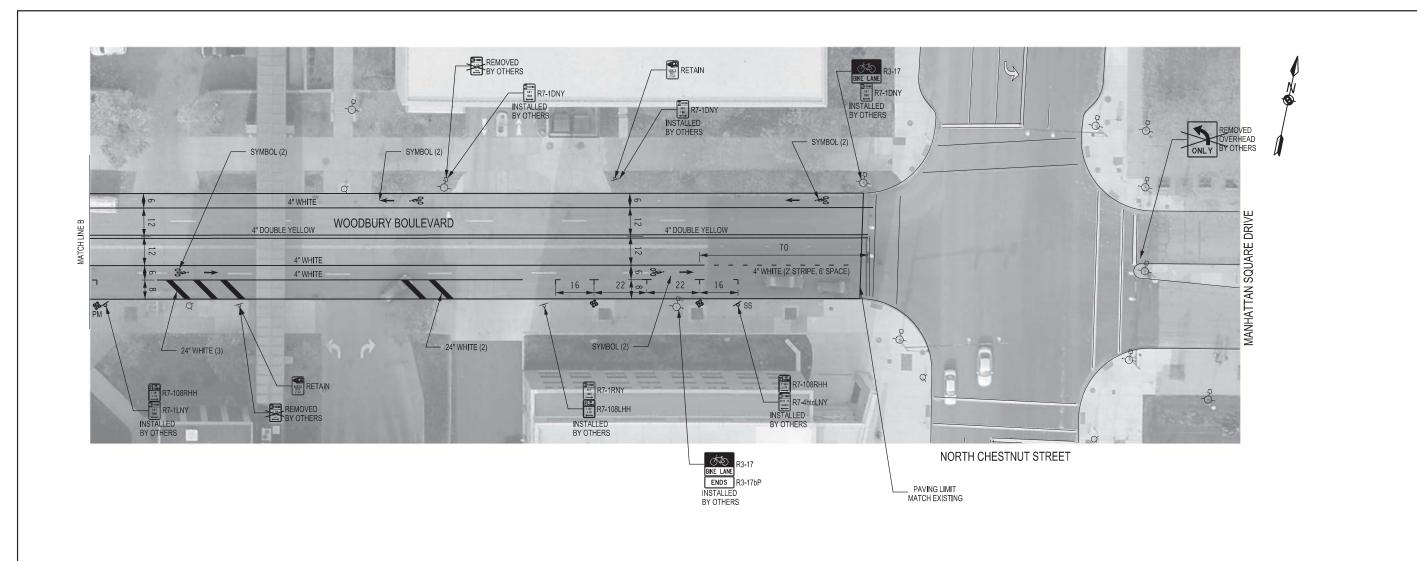













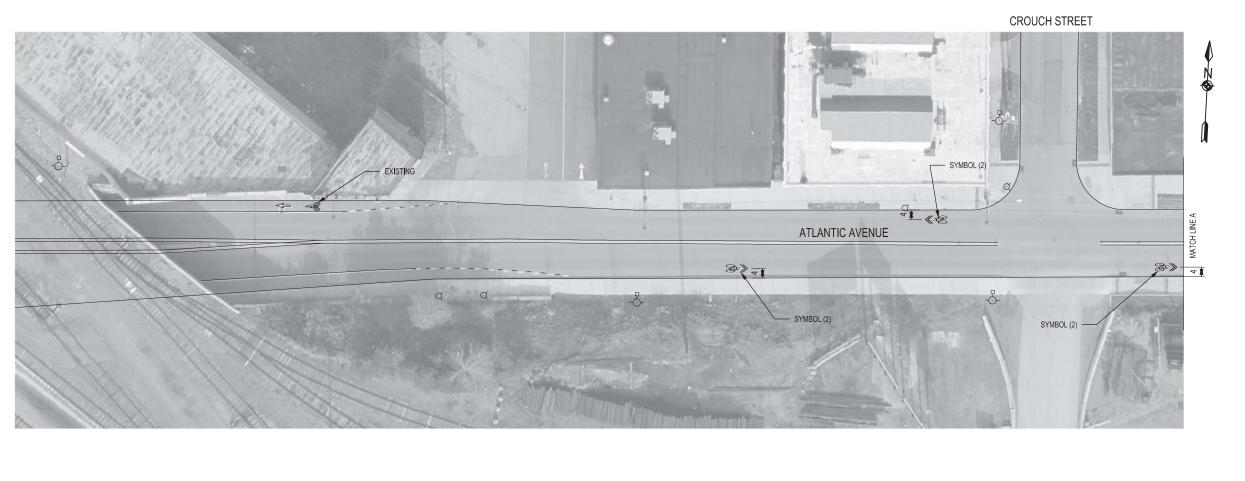


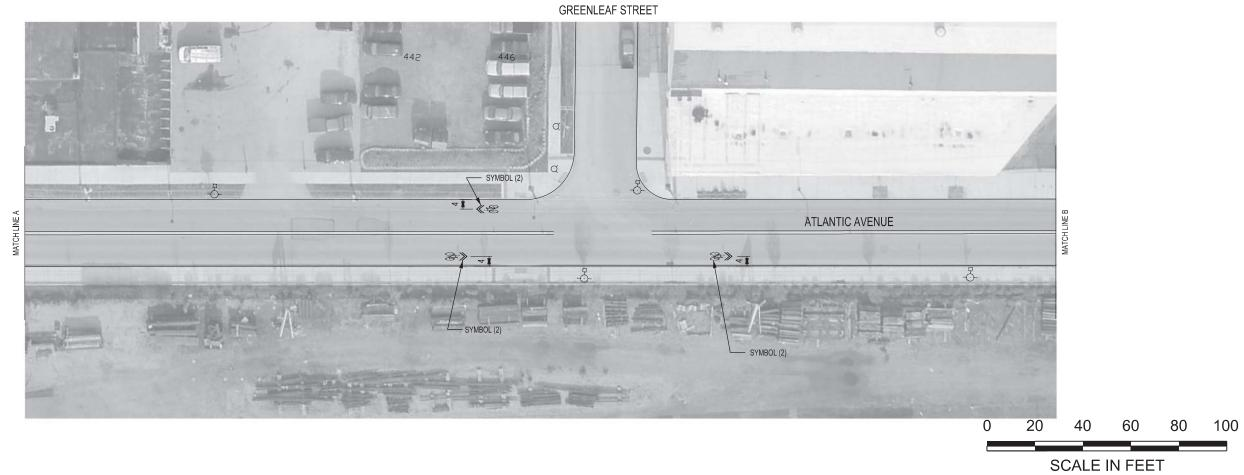
SCALE IN FEET


40

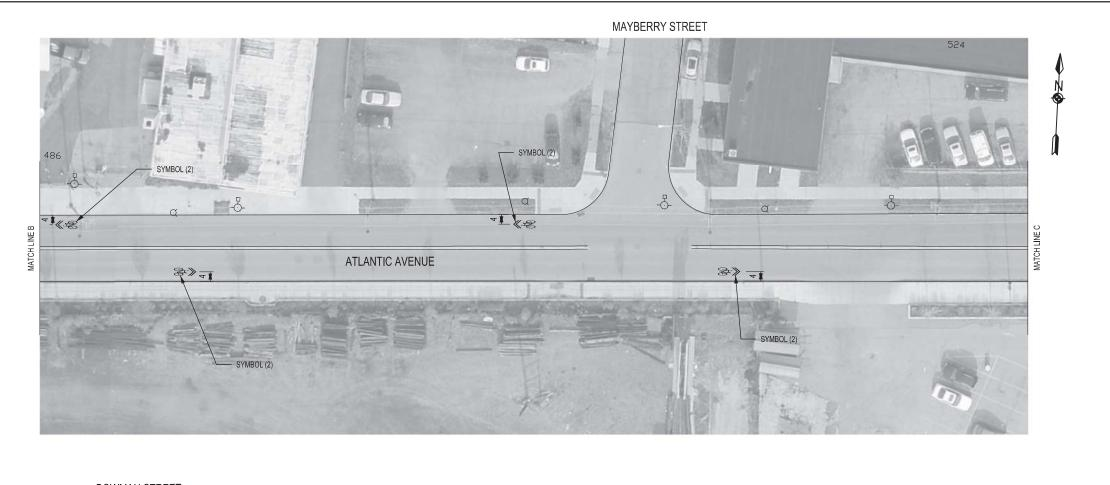
20


80 100











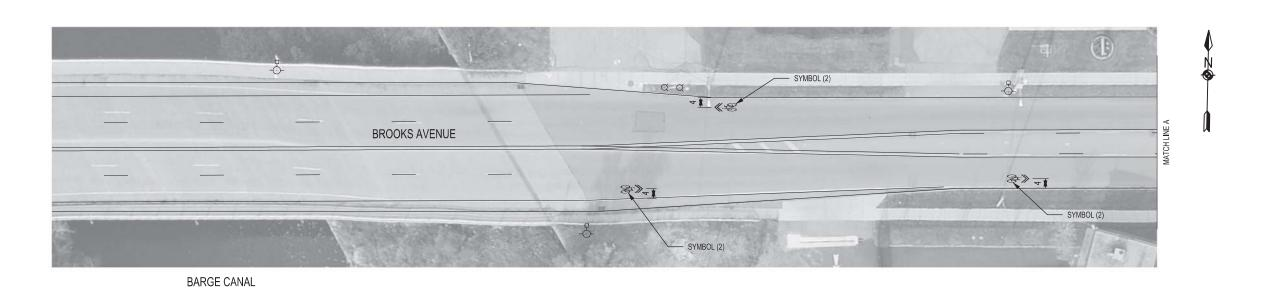
P\_22

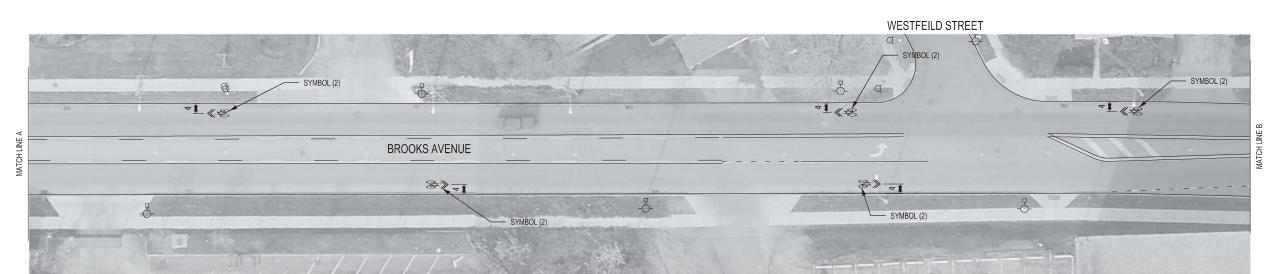
BID SET

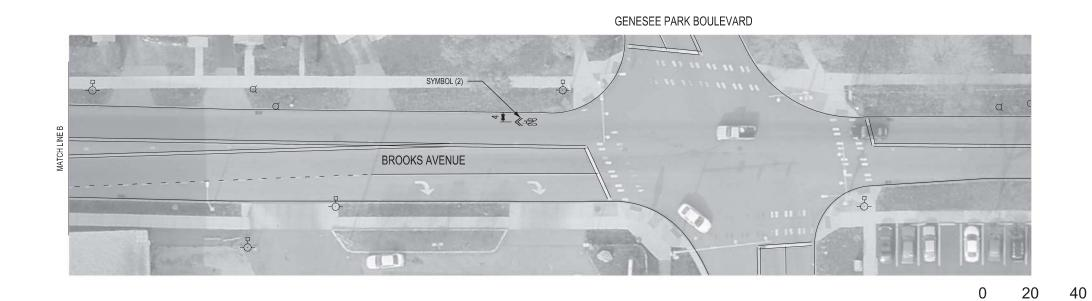
38


80 100

SCALE IN FEET

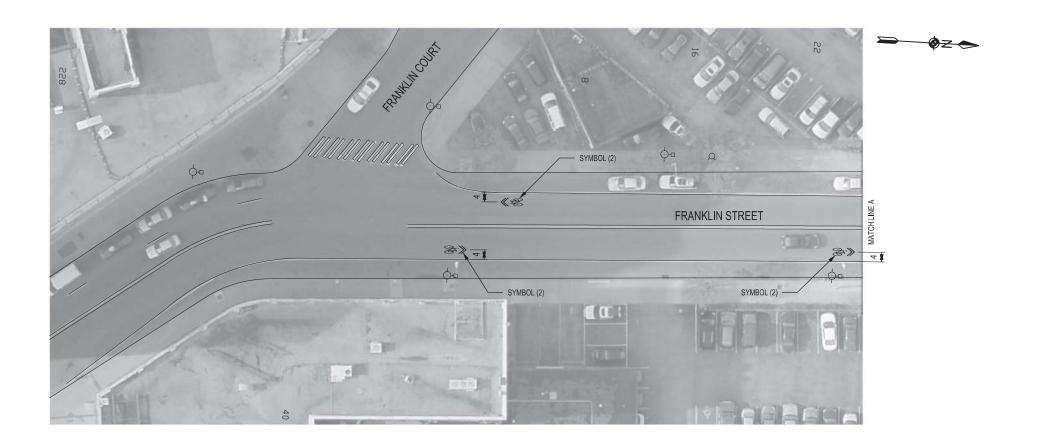


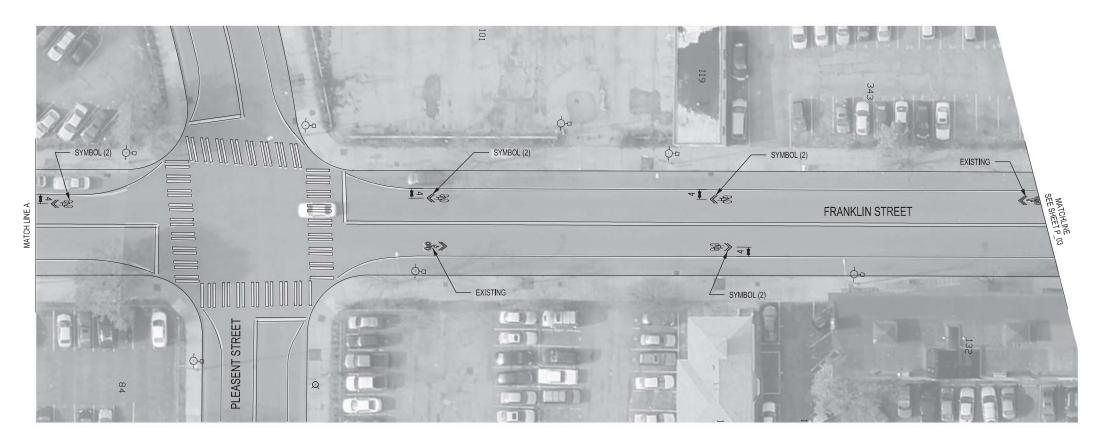


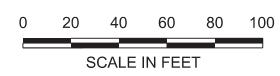




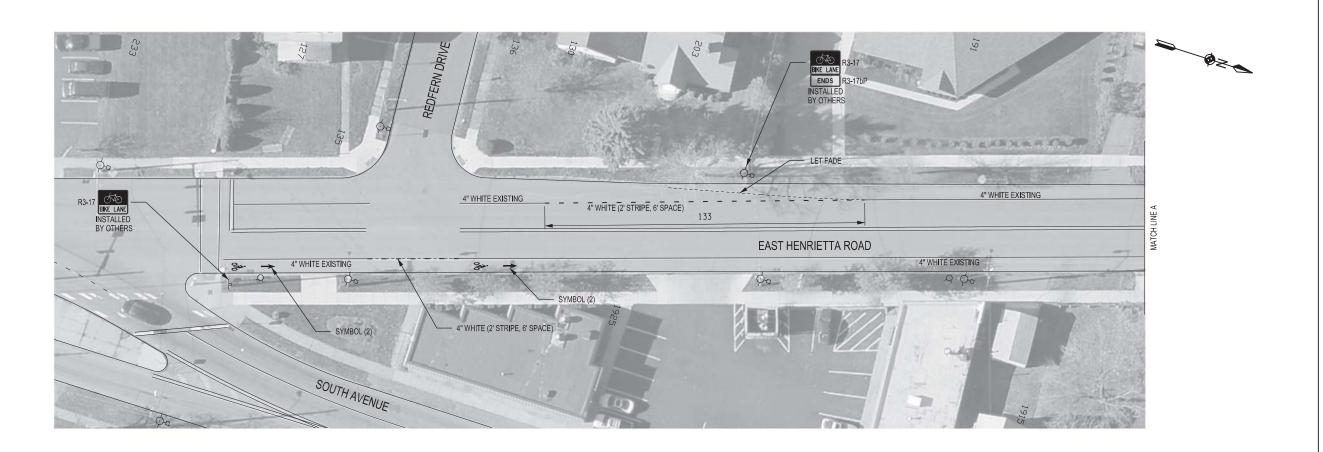
SCALE IN FEET

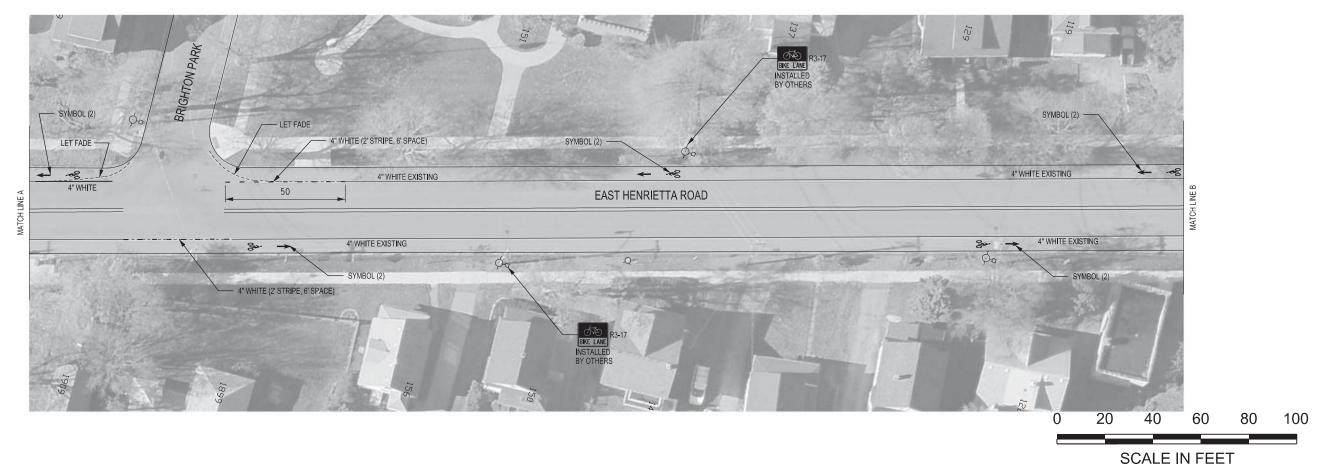






Department of Environmental Services Architecture and Engineering Services City of Rochester, New York			SINEER WILLY LARSEN	UNIT HEAD IN CHARGE ALBERT J.GIGLIO,P.E.	ER JAMES R.MCINTOSH,P.E.			
			PROJECT ENGINEER	UNIT HEAD IN	CITY ENGINEER			
PROJECT TITLE MILLING AND RESURFACING PROGRAM 2014								
					DATE			
					REVISION BY			
					ON			
6-16-2014		J.N.	W.L.	AS SHOWN	14112			
ISSUED	СНЕСКЕО	DRAWN	DESIGN	SCALE	PROJECT NUMBER			
RAWING TITLE FRANKLIN STREET PAVEMENT MARKINGS ONLY								
DRAWING NO.								

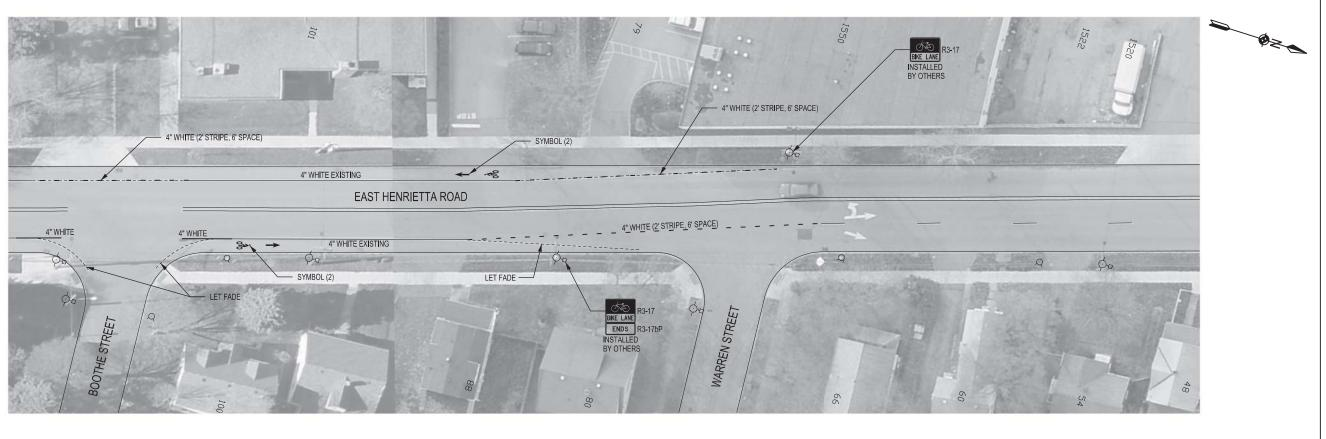





MILLING AND RESURFACING PROGRAM 2014 EAST HENRIETTA ROAD PAVEMENT MARKINGS ONLY P\_25 38

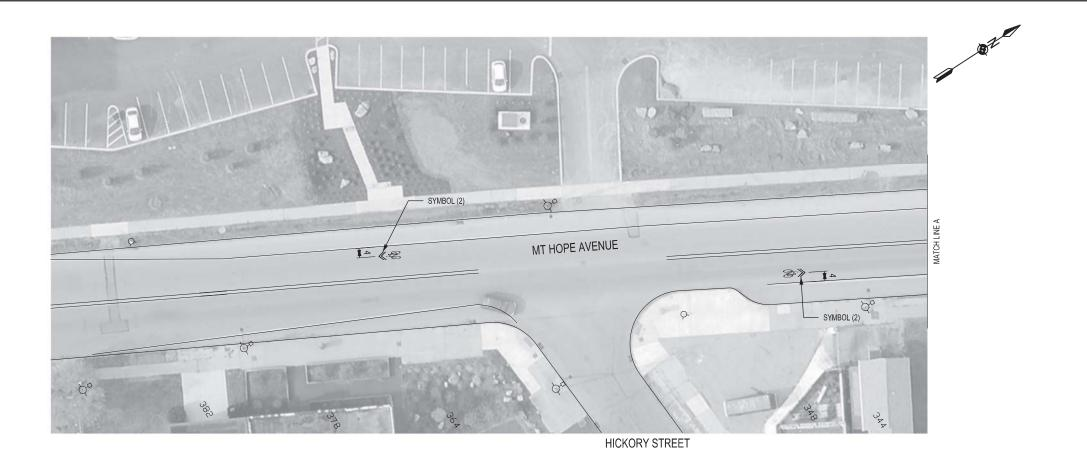
BID SET


DRAWING NO.










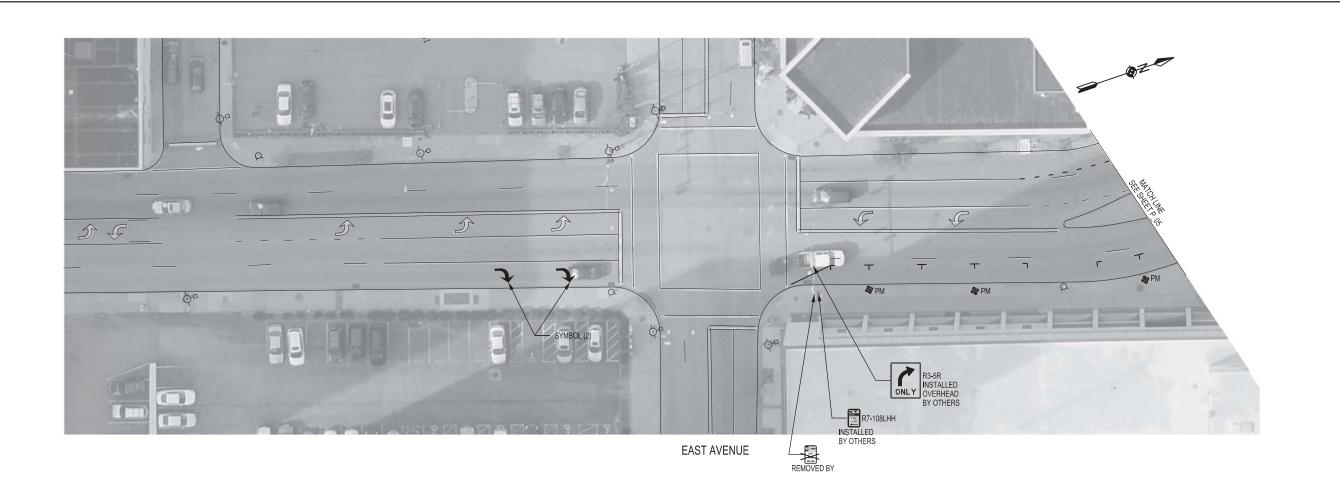



MILLING AND RESURFACING PROGRAM 2014 MT HOPE AVENUE PAVEMENT MARKINGS ONLY DRAWING NO. P\_27 38











80 100 60 SCALE IN FEET

