Main Street Streetscape & Pedestrian Wayfinding Enhancement Phase 2





Public Information Meeting December 12, 2018






Welcome Jeff Mroczek City Project Manager, Landscape Architect

Project Team

- City of Rochester
- NYS Department of Transportation
- Monroe County Department of Transportation
- Stantec Consulting Services, Inc.
- Environmental Design & Research, Landscape Architecture, Engineering, & Environmental Services, D.P.C.







Agenda

Presentation

Project Area

Project Context

Project Description

Schedule/Development Process

Main Street Today

Main Street of the Future

- "Draft" Recommendations
- Proposed Improvements

Pedestrian Wayfinding Signage

Contact Information

Questions & Answers Open House

6:00 to 6:30 PM









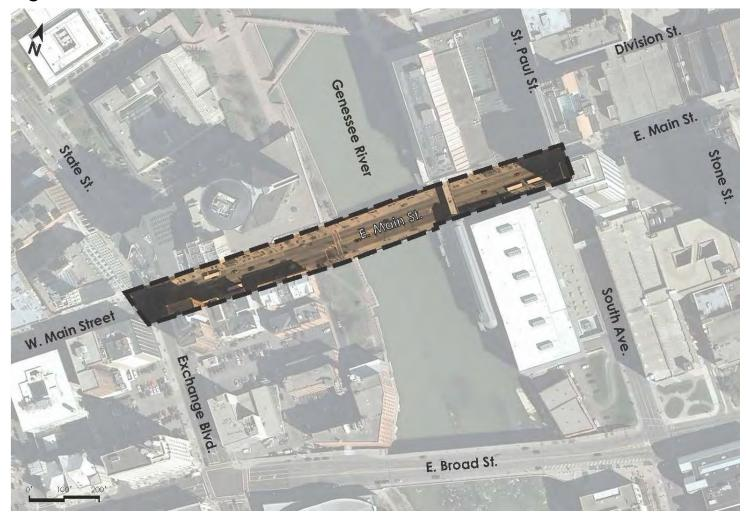
6:30 to 7:00 PM

7:00 to 8:00 PM





Project Area



Project Context

On-going Development in Project Area

"The Rochester Downtown Development Corporation (RDDC) is tracking **\$842.6 million** in downtown development underway in October 2017. New housing and innovation companies are fast-tracking the highly visible transformation underway in the center city."

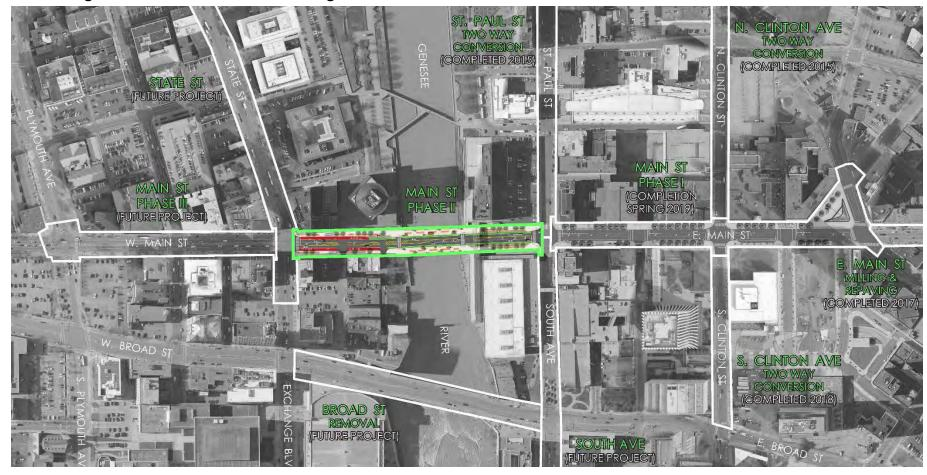
Quote from the RDDC March 2018 Market Report

"ROC the Riverway"

Almost **30 Transformative Projects** in one plan to **Leverage** the value of Rochester's Riverfront. **\$500 Million** in Public Investments.

Project Context

Adjacent Street Projects







Project Description

The functional and aesthetic quality of Main Street is of paramount importance to our city and region's economic development and quality of life.

The new streetscape shall be designed to:

- Improve the conditions for pedestrians & bicyclists
- Enhance the aesthetic nature of the corridor
- Support economic development
- Encourage multi-modal transportation

Project Description

Streetscape Enhancements

- Continuation of treatments that were installed in Phase I
 - New streetscape amenities trees, plantings, furniture, lighting
 - New pavement treatments
 recessed parking, bike lanes, roadway surfaces
- Replace the Bus Stop Shelters

Main Street Bridge

Establish it as a Primary Public Space

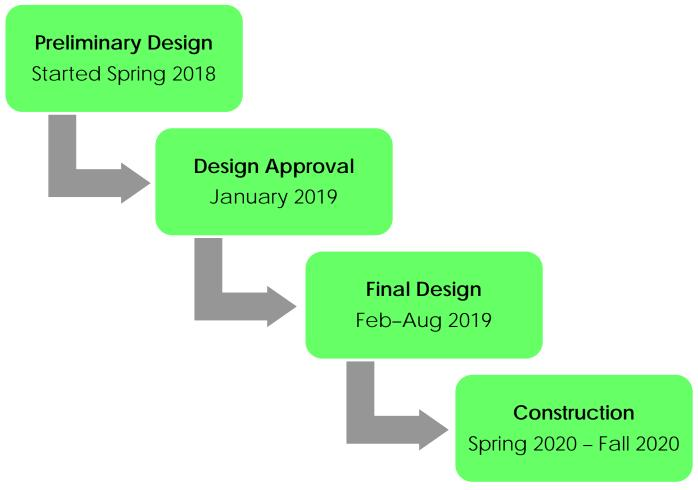
Pedestrian - Oriented Wayfinding

 Install 2 additional Major Wayfinding Signs at the State St / Exchange Blvd Intersection





Schedule / Development Process



Schedule / Development Process

The Next Steps

- Evaluate Community Input
- Obtain Design Approval
- Proceed with Final Plan Development
- Final Design Public Information Meeting (Tentative July 2019)
- Submit Final Plans (August 2019)
- Federal / State Construction Authorization (September 2019)
- Bid and Award (Fall 2019 Winter 2019/2020)
- Construction (Spring Fall 2020)




- Right of Way Width
- Sidewalk Pavement Condition
- Street Lighting
- Street Tree Inventory
- Street Furniture Inventory
- Historic Plaques


- Vehicular Volumes/Patterns
- Bicycle Access
- Parking Availability
- Bus Travel Patterns
- Signage Inventory
- Main Street Bridge
- User Experience





















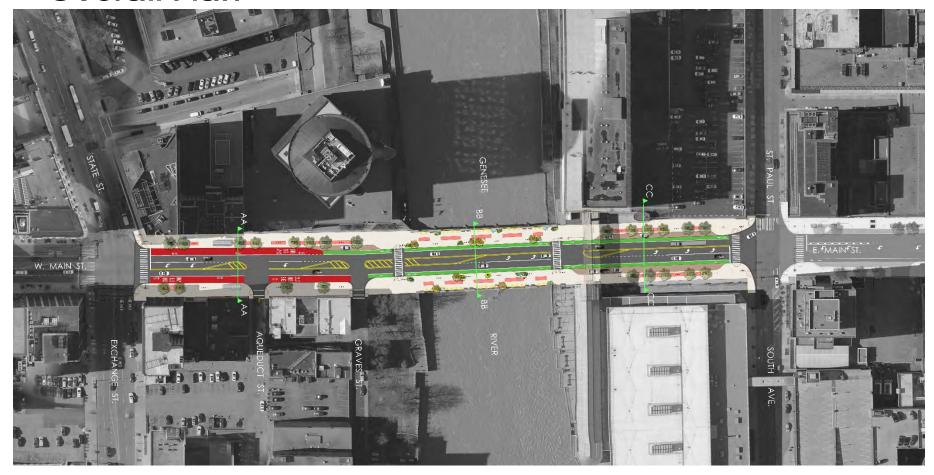


Main Street of the Future

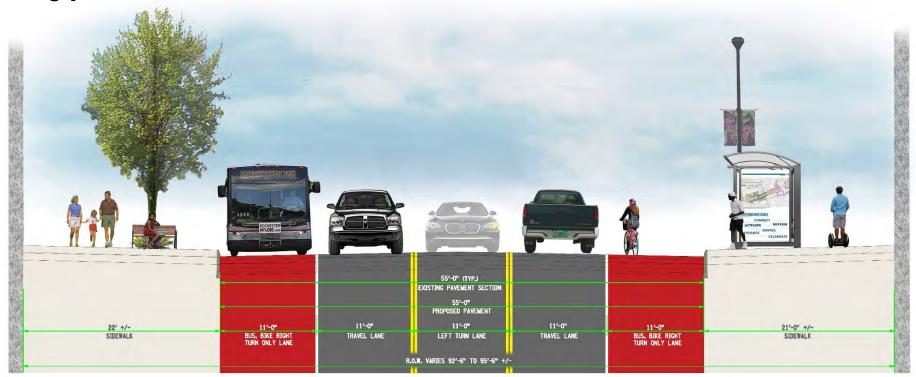
"Draft" Recommendations

- Reconstruct Sidewalks
- Replace/Add Street Trees and Plantings
- Replace/Add Street Furniture
- Provide LED Street Lighting
- Provide Bike Lanes
- Add On-Street Parking (20-25 Spaces)
- Mill, Resurface and Restripe Roadway
- Enhance Main Street Bridge Streetscape
- Install Pedestrian Wayfinding Signage
- Replace Bus Stop Shelters
- Maintenance of Bridge Parapet Walls / Paley Railings

Overall Plan



Typical Section A-A

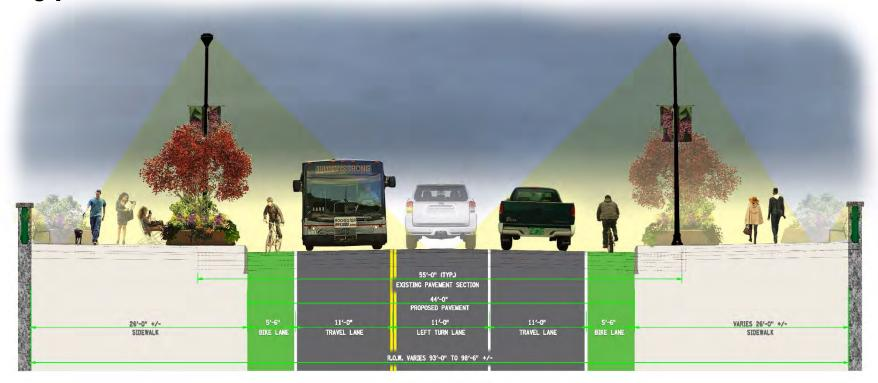


SECTION A-A WEST SIDE - LOOKING EAST



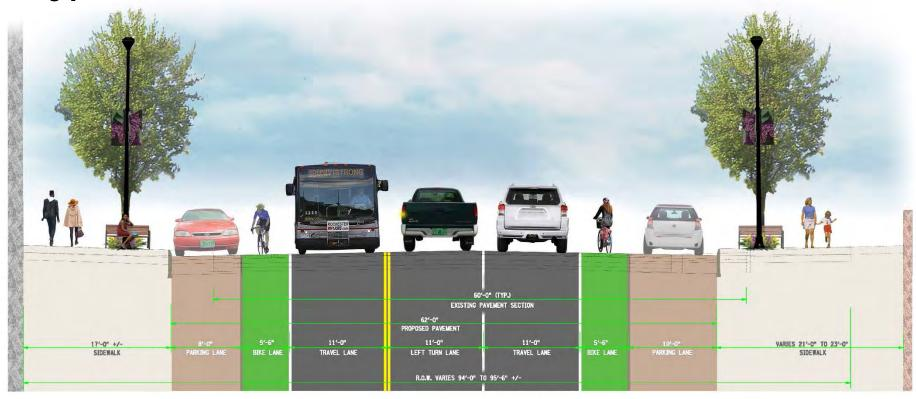


Typical Section B-B



SECTION B-B BRIDGE - LOOKING EAST

Typical Section C-C



SECTION C-C EAST SIDE - LOOKING EAST







Benches, Planters, Charging Stations, and Bike Racks







Wayfinding Kiosk, Trash Receptacles, Bike Lane, and **On-Street Parking**









New Bus Stop Shelters and Colored Bus Lane






Photo from National Association of City Transportation Officials (NACTO) Dedicated Curbside/Offset Bus Lanes


Plant Materials





Pedestrian Wayfinding Signage









Contact Information

Contact Person

Jeff Mroczek, RLA
City of Rochester – DES
City Hall, Room 300B
30 Church Street
Rochester, New York 14614
Email – Jeff.Mroczek@CityofRochester.Gov

Website

http://www.cityofrochester.gov/mainstreet2/

Questions & Answers

