

Agenda



- General Project Overview
- Project Progress
- Project Process & Timeline
- Project / Design Considerations
- Draft Conceptual Alternatives
- Future Meetings & Contacts
- Questions & Answers



Capital Investment of over \$10 Million in this vital area

• 0.90 miles between N. Goodman Street and Culver Road





Why is the project needed?

- Repair and reconstruct deteriorated pavement surface that is nearing its useful life.
- Pedestrian accessibility and safety are in poor condition and do not fully meet current standards.
- The corridor lacks a *safe*, *dedicated*, *bicycle facility* with connectivity to the existing bicycle network.
- Streetscape of the corridor is *visually unappealing* and in need of enhancement for successful revitalization of surrounding properties.



What are the Objectives/Purposes of the Project?

- Reconstruction of pavement that increases the service life and rideability of East Main Street.
- Improve and promote *multi-modal transportation access* including accommodations for pedestrian, bicycle and transit facilities.
- Improve pedestrian facilities to be in compliance with the Americans with
 Disabilities Act Accessibility Guidelines (ADAAG) and the Proposed Accessibility
 Guidelines for Pedestrian Facilities in the Public Right-of-Way (PROWAG) and
 improve the safety of pedestrian, bicycle and motor vehicle traffic.
- Improve *streetscape and public realm* of corridor including enhancements to lighting, landscape, and other amenities that reinforce community identity and support revitalization.
- Improve the *condition of traffic control devices* (signs, pavement markings) in accordance with the National Manual of Uniform Traffic Control Devices and the New York State Supplement (MUTCD).



Project tour – westbound travel





Funding

- Federal Surface Transportation Program Urban Funds (STP-Urban)
 - Applications are submitted with scope and cost
 - Competitive selection: State/Feds decide what projects are funded
 - Awarded projects must follow NYSDOT and FHWA rules and guidelines
- Empire State Development Grant
- City of Rochester






Public Involvement





Graphics



Discussion

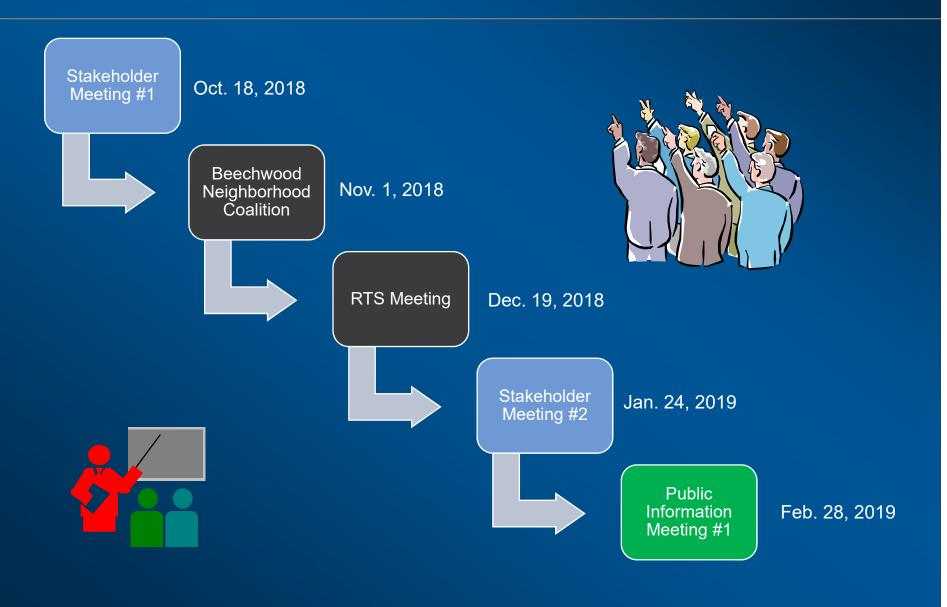


Listening



Meetings held to date





Comments considered



COMMENT SHEET

EAST MAIN STREET RECONSTUCTION PROJECT

P.I.N. 4CR0.05

** PLEASE SUBMIT ALL COMMENTS BY FEBRUARY 8, 2019 **

ZIP CODE:	
424 F21	
	28
	83
	84
	86
	¥3
	705
	725
	*

	ZIP CODE:

ALL COMMENTS WILL BE CONSIDERED IN FURTHER PROJECT DEVELOPMENT.
PLEASE FOLD AS SHOWN ON BACK, TAPE, AND MAIL.
Comments may also be e-mailed to:
thubbard@cityofrochester.gov

FOLD ALONG THIS LINE:

RETURN ADDRESS:

PLACE STAMP HERE

City of Rochester Department of Environmental Services City Hall Room 300B, 30 Church Street Rochester, NY 14614-1290

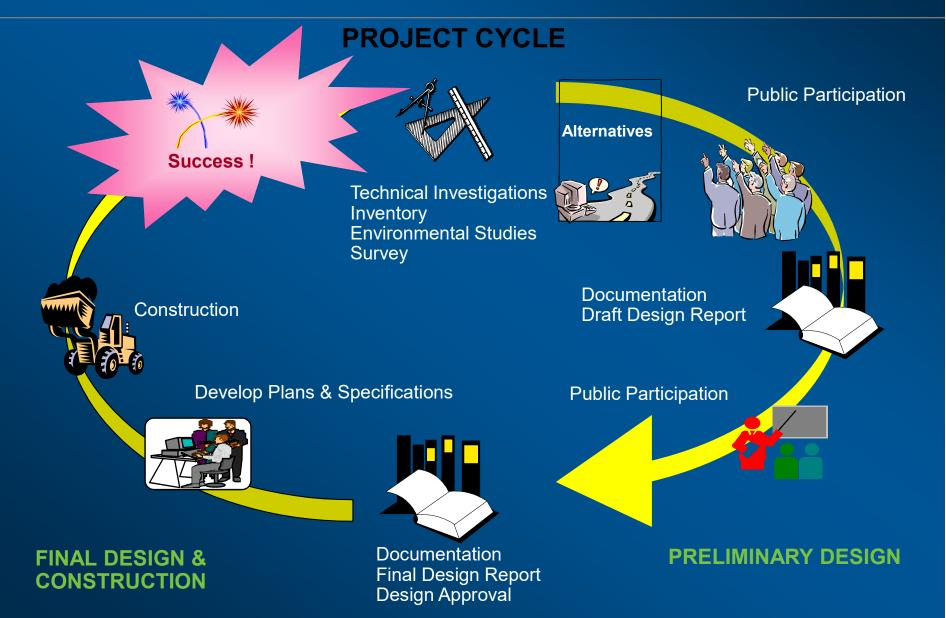
Attn: Tim Hubbard

FOLD ALONG THIS LINE:

Project Process & Timeline

Project Process





Project Timeline





Kick Off



December 2019

Detailed Design Complete

April 2020

Construction Starts



March / April 2019

Preliminary Design Complete / Design Approval



December 2019

Bidding Starts

November 2021

Construction Complete

Project Considerations





Cars

Transit

Bicycles & Pedestrians





So, what might we improve?





So, what might we improve?

Pavement narrowing with new pavement surface





So, what might we improve?

• Potential Bicycle Accommodations – Complete Streets





So, what might we improve?

• Sidewalks / ADA Accessibility





So, what might we improve?

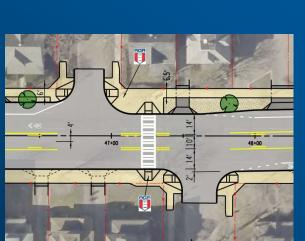
Safety

Bicycles

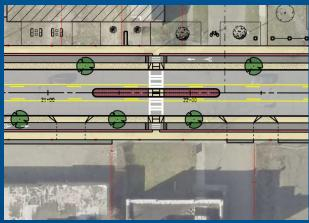


Pedestrians











So, what might we improve?

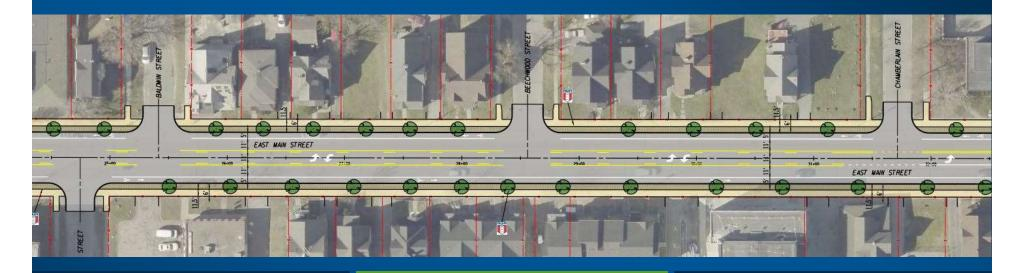
• Landscape / Streetscape / Street lighting systems



Draft Conceptual Alternatives

Draft Concepts Developed / Presented





ONE

Conventional Bike Lane





TWO

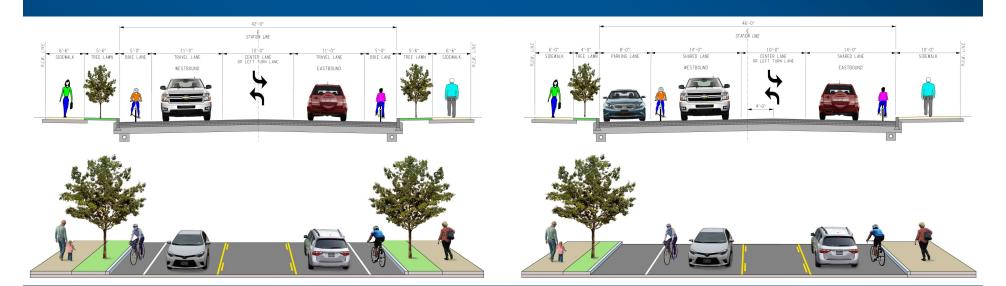
Sidewalk Level
 One-Way Cycle Track



Draft Conceptual Alternative 1



Conventional Bike Lane



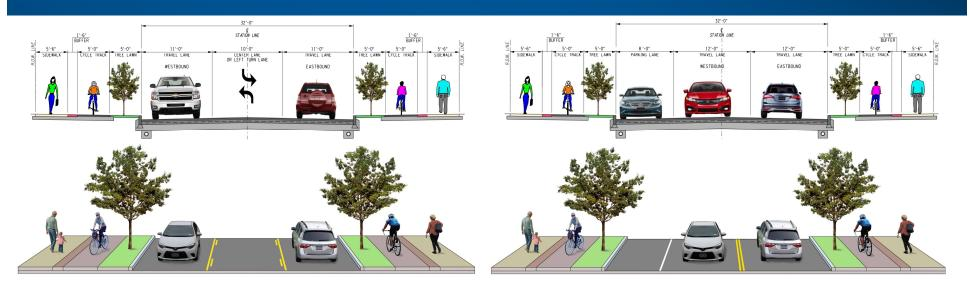
Section without parking

Section with parking

Draft Conceptual Alternative 2



Sidewalk Level One-way Cycle Track



Section without parking

Section with parking &


No center turn lane

Future Meetings & Contacts

Future Meetings



- Preliminary Design Phase
 - Public information meeting
 - Discuss Design Approval Document
 - Present preferred alternative
 - · Complete the process so project can move into design
- Final Design Phase
 - Landscape / streetscape / buffer treatments / amenities
 - Street lighting
 - Other improvements such as watermain improvements



Contacts



- Erdman Anthony
 - Bill McCormick: mccormickwp@erdmananthony.com
 - Rob Schiller: schiller: schillerr@erdmananthony.com
- City of Rochester
 - Tim Hubbard: tim.hubbard@cityofrochester.gov

Additional information / graphics on City of Rochester website

http://www.cityofrochester.gov/EastMainSt/



Questions?

"Answers"


Discussions.

Draft Concepts Developed / Presented



Draft Conceptual Alternative 1

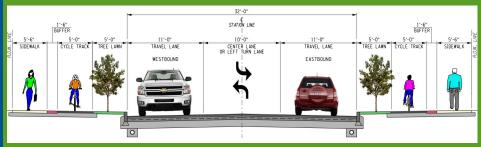
Conventional Bike Lane (without parking)





Draft Conceptual Alternative 2

Sidewalk Level One-Way Cycle Track (without parking)



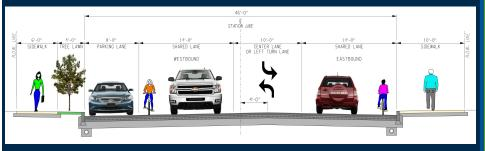


Draft Concepts Developed / Presented



Draft Conceptual Alternative 1

Conventional Bike Lane (with parking)





Draft Conceptual Alternative 2

Sidewalk Level One-Way Cycle Track (with parking)

