# WARING ROAD IMPROVEMENT PROJECT





City of Rochester
Department of
Environmental Services

City Hall Room 300B 30 Church Street Rochester, NY



### INTRODUCTION

- ▶ Format of this Meeting
  - We'd like to take attendance. Please use the "chat" feature to provide your name and address.
  - Meeting participants will be muted during the presentation.
  - Meeting participants on a computer should use the "Q &A" feature to type a question or "raise hand" feature if you would like to speak your question.
  - Meeting participants who called in by phone can dial \*9 to "raise your hand" at the end of the meeting to ask a question.





#### **PROJECT TEAM**

# **Mayor Lovely Warren**

## Department of Environmental Services

- **▶** Commissioner, Norman H. Jones
- ► City Engineer, Holly Barrett, P.E.
- ► Managing Engineer of Street Design, Dominic Fekete, P.E.
- Street Design Project Manager,Lisa Reyes

# Waring Road Advisors/Consulting Firms

- ► NYSDOT Craig Ekstrom, P.E.
- ► MCDOT Jim Pond, P.E.
- ► CPL Dan Duprey, P.E. and Ron Rink, P.E.
- ► Ravi Engineers and Land Surveying
- ► RK Hite





# **AGENDA**



- **▶** Project Overview
- ► Public Outreach Held to Date
- **▶** Proposed Improvements
- **▶** Other Improvements
- ► Project Schedule





# **GENERAL PROJECT OVERVIEW**

0.80 miles Between Norton Street and Culver Road/Woodman Park







#### **PROJECT OVERVIEW**

**Objectives/Purpose of the Project** 

- ► Improve pavement condition/service life.
- ► Construct a new and improved street incorporating the City's Complete Streets Policy.
- ► Improve and promote multi-modal transportation access with new pedestrian, and bicycle features.
- ► Improve pedestrian facilities to be in compliance with current standards.
- ► Improve streetscape and the public corridor.
- ► Improve the condition of traffic control devices (signals, signs, pavement markings.





#### PUBLIC OUTREACH HELD TO DATE


- ► Community Advisory Group Meeting March 2012
- ► Public Informational Meeting #1 May 2012
- ▶ Public Informational Meeting #2 December 2013
- ▶ Project Placed on Hold to Secure Additional Funding.
- ▶ Public Informational Meeting #3 July 8, 2020





### PROPOSED IMPROVEMENTS

- Pavement Reconstruction
- ► Granite Curbs and Curb Bump outs
- ▶ Concrete Sidewalks
- ► ADA Curb Ramps
- Driveway Aprons
- ▶ 6-ft Bike Lanes
- ► Defined On-Street Parking
- ► Trees and Green Space
- Water Main, Services and Hydrants
- ► Drainage Catch Basins
- ► Water Quality Features

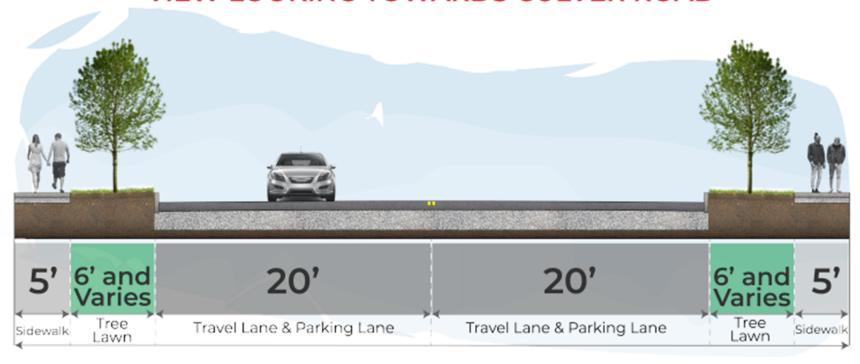




A rendering of the proposed corridor will be available later this week on the Waring Road project website: https://www.cityofrochester.gov/waringroad/



# EXISTING SECTION VIEW LOOKING TOWARDS CULVER ROAD



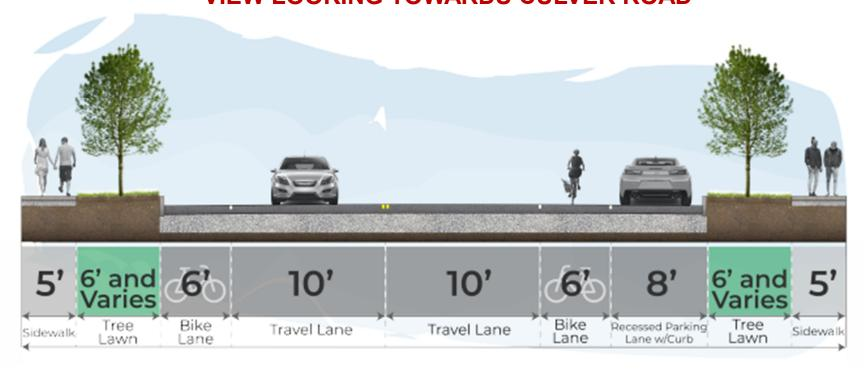
EXISTING PAVEMENT WIDTH

- Existing Road Section along Waring Road
- ► Undefined Travel and Parking Lanes





# SECTION WITH PARKING AND BIKE LANES VIEW LOOKING TOWARDS CULVER ROAD



VIEW LOOKING TOWARDS CULVER ROAD MAINTAIN EXISTING PAVEMENT WIDTH

- ▶ Provide Defined On-Street Parking Along West Side of Waring Road
- ▶ Provide Designated 6' Wide On-Street Bike Lanes





# **EXAMPLE SECTION WITH PARKING AND BIKE LANES**

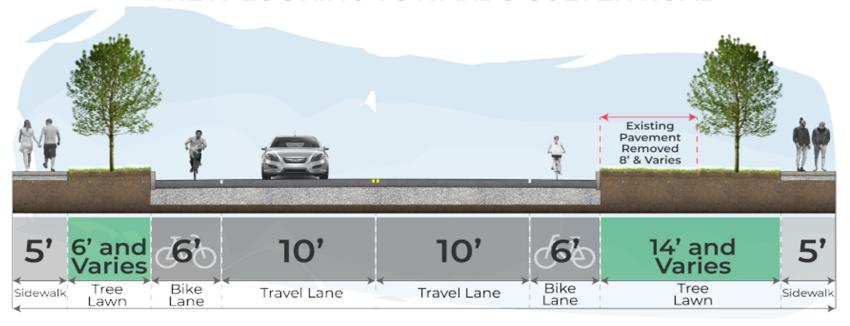






# SECTION WITH NO PARKING AND BIKE LANES

VIEW LOOKING TOWARDS CULVER ROAD



PAVEMENT NARROWING

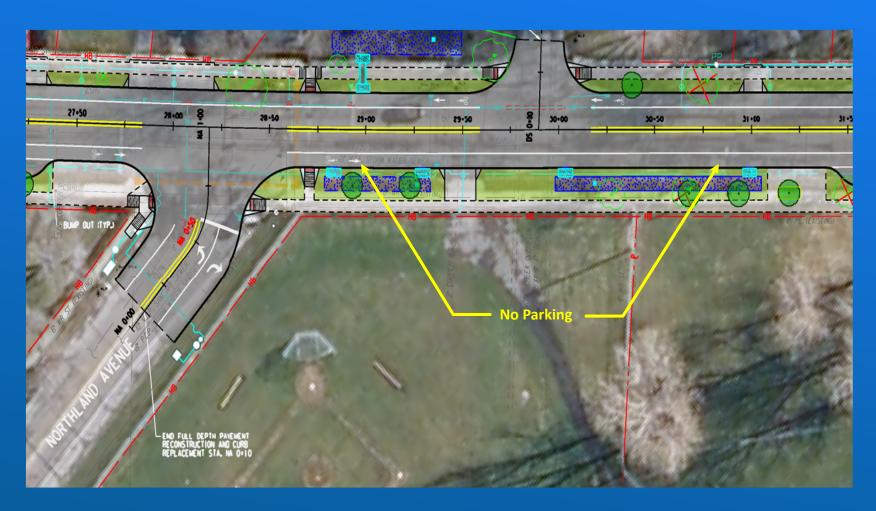
- ► Pavement Narrowing
  - ► Provides Traffic Calming Measure
  - ► Widened Tree-Lawn Provides Additional Green Space
  - ► Improves Sight Distance at Side Streets





# **EXAMPLE OF PAVEMENT NARROWING**

No On-Street Parking

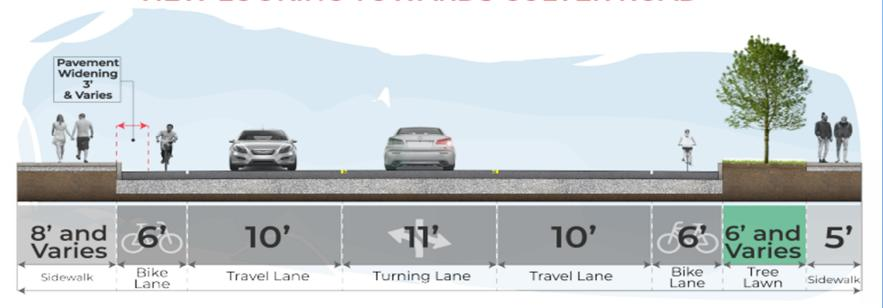






#### SECTION WITH CENTER TURNING LANE & BIKE LANES

VIEW LOOKING TOWARDS CULVER ROAD



PAVEMENT WIDENING

- ▶ Pavement widening by 3-ft on the east side at the plaza.
- ► Facilitate left turn movements into the plaza and side streets opposite the plaza.
- ▶ Will help to minimize potential side swipes.





#### TWO WAY LEFT TURN LANE AT WARING PLAZA







### **PROPOSED IMPROVEMENTS**

- ► Upgrade Pedestrian Facilities
  - Add Curb Bump Outs for Defined Parking Areas and Traffic Calming
  - All New Concrete Sidewalks with ADA Accessible Curb Ramps







# **EXAMPLE CURB BUMP OUT**







#### PROPOSED IMPROVEMENTS

- ► Intersection Re-Alignments
  - ► Blakeslee, Traver, Lyceum, Ashwood, Fieldwood, Marne, Northland, Crossfield
  - ► Better Approach Angle To Waring Rd Will Provide Better Sight Distances
  - ► Improves safety Vehicles Will Be Able To See Greater Distances Along Waring Road









# **EXAMPLE INTERSECTION RE-ALIGNMENTS**

Blakeslee Street and Traver Circle







- ► New Traffic Signal Equipment
  - ► Intersection of Culver Rd/Woodman Pk and Waring Rd includes new Signal Poles and Pedestrian Poles
- ► Traffic Signal Removal
  - ► Intersection of Northland Ave and Waring Rd —Replaced with Stop Sign on Northland Ave, no Stop Signs on Waring Rd.
    - ► Current Signal is not required Removal will reduce delays.
    - ▶ Intersection will be re-aligned to provide better sight distance.
- ▶ New Pavement Striping
  - ▶ Provides Defined Travel Lanes, Bike Lanes and Parking Areas
- ► Install New Water Main, Water Services and Hydrants
  - ▶ Existing 8" ductile iron main installed between 1922 and 1933.
  - ▶ New 8" PVCO water main.
  - ▶ 51 new water services.





► Traffic Signal Removal – Northland Avenue







- ► Bio-Retention Areas
  - ► As part of NYSDEC General Permit GP 0-20-001, Water Quality is Required for Construction Projects That Disturb More Than One Acre and on Separate Sewers.
- ▶ Tree Plantings
  - ► Over 70 New Tree Planting Sites Along Waring Rd. Between the Sidewalk and Curb





- ► Typical Bio-Retention Area
  - ▶ Bio-retention is the process in which contaminants and sedimentation are removed from stormwater runoff. Stormwater is collected in the treatment areas and passes through a filtering material removing pollutants providing a "cleaner" stormwater runoff as it leaves the site.







► Street Lighting on Wood Poles

Former Lighting Fixture – High Pressure Sodium Cobra Head Fixtures



Upgraded Lighting Fixture - LED Cobra Head Fixtures



- New LED Fixtures Installed 2016
- Provides Increased Energy Efficiency, More Cost Efficient, Reduces Maintenance Frequency and Better Color Rendering Index





#### **ROW ACQUISITION**

#### THIS HAS CHANGED FROM THE PREVIOUS MEETING

### Reduce from seven (7) takings to only one (1)

- ► Small Corner Acquisition needed at:
  - 90 Waring Road at the Intersection with Crossfield Road.
  - Required as a Result of Intersection Re-alignment.
- Previous Acquisitions not Required as a Result of Sidewalk Redesign at:
  - ▶ 505 Waring Rd. (Blakeslee Rd.)
  - ▶ 451 Waring Rd. (Traver Circle)
  - ▶ 375 Waring Rd. (Lyceum St.)
  - ▶ 202 Waring Rd. (Elbert St.)
  - ▶ 5 Elbert St. (Waring Rd.)
  - ► 65 Waring Rd. (Woodman Pk.)







- ► Private Utility Work:
  - ► RG& E Gas Major RG&E Leak Prone Main Replacement Project to begin in the next few weeks. A new 16" wrapped steel gas main will be installed along the entire length of the Waring Road
  - ▶ Work to commence in the coming weeks.
  - ► RG&E to send notifications to residents in the coming days. This project will replace an existing 16" wrapped steel gas main located under the sidewalk on the west side of Waring Rd.





- ► Private Utility Work:
  - ► RG&E Electric Replace poles along the road and will transfer wires to new poles.
  - ► Frontier Will transfer all their cables onto the new poles.
  - ► Spectrum Will transfer all their cables onto the new poles.
  - ► Greenlight Will transfer all their cables onto the new poles.





#### **PROJECT SCHEDULE**

- ► Final Design: Complete by November 2020
- ▶ ROW Acquisition Phase: Complete by October 2020
- ► Anticipated Construction Start: Spring 2021
- ► Anticipated Construction Completion: Fall of 2022
  - Construction funding administered by NYSDOT





#### Thank You!

# **QUESTIONS?**

City of Rochester
Department of
Environmental Services

City Hall Room 300B 30 Church Street Rochester, NY

On a Computer, use the "Q & A" to type a question or "raise hand" feature to speak your question or On a Phone, dial \*9 to "raise your hand" to ask a question

Additional Information:
https://www.cityofrochester.gov/WaringRoad
Lisa.Reyes@cityofrochester.gov
585-428-6354



